SLS 221ES-22 REENGROSSED

2022 First Extraordinary Session

SENATE BILL NO. 15

BY SENATOR HEWITT

COURTS. Provides for redistricting of the Supreme Court. (2/3 - CA5s4) (Item #6)

1	AN ACT
2	To enact R.S. 13:101.2 and 101.3, and to repeal R.S. 13:101, 101.1, and 312.4, relative to
3	the supreme court; to provide relative to redistricting supreme court justice districts;
4	to provide for the filling of vacancies; to eliminate statutory provisions for a
5	temporary additional judgeship for the Court of Appeal for the Fourth Circuit and
6	such judge's appointment to the supreme court; and to provide for related matters.
7	Be it enacted by the Legislature of Louisiana:
8	Section 1. R.S. 13:101.2 and 101.3 are hereby enacted to read as follows:
9	§101.2. Supreme court districts; justices
10	The state shall be divided into seven supreme court districts. The
11	supreme court shall be composed of one justice elected from each of the seven
12	districts as set forth below:
13	(1) District 1 is composed of Precincts 1, 2, 3, 4, 5, 7, 8, 9, 10, 11, 12, 13,
14	14, 15, 16, 17, 18, 19, 20, 21, 22, 23, 24, 25, 26, 27, 28, 29, 30, 31, 32, 33, 34, 35, 36,
15	37, 38, 39, 40, 41, 42, 43, 44, 45, 46, 51, 52, 53, 54, 58, 59, 60, 61, 62, 63, 64, 65, 66,
16	67, 68, 69, 70, 71, 72, 73, 74, 75, 76, 77, 78, 79, 80, 81, 82, 83, 84, 85, 86, 87, 88, 89,
17	90, 91, 92, 93, 94, 95, 96, 97, 98, 99, 100, 101, 102, 103, 105, 106, 117, 118, 119,

1	120, 121, 122, 123, 124, 125A, 125B, 126, 127, 128, 129, 130, 132, 134, 136, 1-H,
2	2-H, 3-H, 4-H, 5-H, 6-H, 7-H, 8-H, 9-H, 1-K, 2-K, 3-K, 4-K, 5-K, 6-KA, 6-KB,
3	7-KA, 7-KB, 8-K, 9-K, 10-K, 11-K, 12-K, 13-KA, 14-K, 15-K, 16-K, 17-K, 18-K,
4	19-K, 20-K, 25-K, 27-K, 28-K, 34-K and 35-K of Jefferson Parish; Precincts
5	4-14, 4-15, 4-17, 4-17A, 4-18, 4-20, 4-21, 4-22, 4-23, 5-17, 5-18, 17-18A, 17-19 and
6	17-20 of Orleans Parish; St. Helena Parish; St. Tammany Parish; Tangipahoa
7	Parish and Washington Parish.
8	(2) District 2 is composed of Allen Parish; Beauregard Parish; Bossier
9	Parish; Caddo Parish; De Soto Parish; Evangeline Parish; Natchitoches Parish;
10	Red River Parish; Sabine Parish; Vernon Parish; and Webster Parish.
11	(3) District 3 is composed of Acadia Parish; Calcasieu Parish; Cameron
12	Parish; Jefferson Davis Parish; Lafayette Parish; Precincts 8, 10, 11, 12, 14, 18,
13	19, 20, 21, 22, 23, 24, 25, 26, 27, 28, 29, 32, 33, 34, 35, 36, 37, 38, 41, 42, 43, 44, 45,
14	46, 47, 48, 49, 50, 51 and 52 of St. Landry Parish and Vermilion Parish.
15	(4) District 4 is composed of Avoyelles Parish; Bienville Parish; Caldwell
16	Parish; Catahoula Parish; Claiborne Parish; Concordia Parish; East Carroll
17	Parish; East Feliciana Parish; Franklin Parish; Grant Parish; Jackson Parish;
18	La Salle Parish; Lincoln Parish; Madison Parish; Morehouse Parish; Ouachita
19	Parish; Pointe Coupee Parish; Rapides Parish; Richland Parish; Tensas Parish;
20	Union Parish; West Carroll Parish; West Feliciana Parish and Winn Parish.
21	(5) District 5 is composed of Precincts 1, 2, 3, 4, 5, 6, 7, 8, 9, 10, 11, 12,
22	13, 14, 15, 16, 17, 18, 20, 21, 22, 23, 24, 25, 26, 27, 32, 33, 34, 35, 40, 41, 43, 58, 61,
23	62, 63, 64, 66, 71, 72, 73, 76, 77 and 78 of Ascension Parish; Precincts 1-1, 1-2,
24	1-3, 1-4, 1-5, 1-6, 1-7, 1-8, 1-9, 1-10, 1-11, 1-12, 1-13, 1-14, 1-15, 1-16, 1-17, 1-18,
25	1-19, 1-20, 1-21, 1-22, 1-23, 1-24, 1-25, 1-26, 1-27, 1-28, 1-29, 1-30, 1-31, 1-32,
26	1-33, 1-34, 1-35, 1-36, 1-37, 1-38, 1-39, 1-40, 1-41, 1-42, 1-43, 1-44, 1-45, 1-46,
27	1-47, 1-48, 1-49, 1-50, 1-51, 1-52, 1-53, 1-54, 1-55, 1-56, 1-57, 1-58, 1-59, 1-60,
28	1-61, 1-62, 1-63, 1-64, 1-65, 1-66, 1-67, 1-68, 1-69, 1-70, 1-71, 1-72, 1-73, 1-74,
29	1-75, 1-76, 1-77, 1-78, 1-79, 1-80, 1-81, 1-82, 1-83, 1-84, 1-85, 1-86, 1-87, 1-88,

1	1-89, 1-90, 1-91, 1-92, 1-93, 1-94, 1-95, 1-97, 1-98, 1-99, 1-100, 1-101, 1-102,
2	1-103, 1-104, 1-105, 1-107, 2-1, 2-2, 2-4, 2-6, 2-7, 2-8, 2-9, 2-10, 2-11, 2-12, 2-13,
3	2-16, 2-17, 2-19, 2-20, 2-22, 2-23, 2-24, 2-25, 2-27, 2-30, 2-31, 2-33, 3-1, 3-2, 3-3,
4	3-4, 3-5, 3-6, 3-7, 3-8, 3-9, 3-10, 3-11, 3-12, 3-13, 3-14, 3-15, 3-16, 3-17, 3-18, 3-19,
5	3-20, 3-21, 3-22, 3-23, 3-24, 3-25, 3-26, 3-27, 3-28, 3-29, 3-30, 3-31, 3-32, 3-33,
6	3-34, 3-35, 3-36, 3-37, 3-38, 3-39, 3-40, 3-41, 3-43, 3-44, 3-45, 3-46, 3-47, 3-48,
7	3-49, 3-50, 3-51, 3-52, 3-53, 3-54, 3-55, 3-56, 3-57, 3-58, 3-59, 3-60, 3-61, 3-62,
8	3-63, 3-64, 3-65, 3-66, 3-67, 3-68, 3-69, 3-70, 3-71 and 3-72 of East Baton Rouge
9	Parish and Livingston Parish.
10	(6) District 6 is composed of Assumption Parish; Precincts 2-3, 2-5, 2-14,
11	2-15, 2-18, 2-21, 2-26, 2-28, 2-29, 2-32, 2-34, 2-35, 2-36 and 2-37 of East Baton
12	Rouge Parish; Iberia Parish; Precincts 4, 5, 13, 14, 15B, 17, 18, 22, 24, 25, 26, 27,
13	28, 29, 31 and 32 of Iberville Parish; Precincts 171, 172, 174, 175, 176, 177, 178,
14	179A, 182, 183, 184, 185A, 185B, 189, 190, 192, 193A, 193B, 194B, 198, 199, 202,
15	203, 204, 210, 211, 246, 247, 248, 1-G, 2-G, 3-G, 4-G, 5-G, 6-G, 7-G, 8-G, 9-G,
16	10-G, 1-GI, 1-L, 1-W, 3-W, 4-W, 5-W, 6-W and 7-W of Jefferson Parish;
17	Lafourche Parish; Plaquemines Parish; St. Bernard Parish; Precincts 1-6, 2-1,
18	2-2, 2-3, 2-4, 2-5, 2-6, 3-1, 3-2, 3-3, 4-1, 4-2, 4-3, 4-4, 6-7, 6-8, 7-1, 7-2, 7-3 and 7-4
19	of St. Charles Parish; Precincts 1, 2, 3, 4, 5, 6, 7, 7A, 9, 13, 15, 16, 17, 30, 31, 39
20	and 40 of St. Landry Parish; St. Martin Parish; St. Mary Parish; Terrebonne
21	Parish and West Baton Rouge Parish.
22	(7) District 7 is composed of Precincts 28, 30, 31, 36, 37, 39, 42, 44, 45,
23	47, 48, 50, 51, 52, 53, 54, 55, 57 and 65 of Ascension Parish; Precincts 1, 3, 6, 7,
24	9, 10, 11, 12, 13C, 14A, 15, 16, 19, 20, 21 and 23 of Iberville Parish; Precincts 55,
25	56, 57, 104, 108, 115, 116, 131, 133, 138, 150, 151, 152, 153, 154, 155, 156, 157A,
26	157B, 170, 173, 179B, 180, 181, 187, 188, 191, 194A, 195, 196, 197A, 197B, 200,
27	201, 205, 212, 213A, 213B, 213C, 214A, 214B, 215, 216A, 216B, 216C, 217, 225,
28	226, 227, 228, 229, 230, 231, 232A, 232B, 234, 235, 236, 237, 238A, 238B, 11-G,
29	12-G, 13-G, 13-KB, 21-K, 22-K, 23-K, 24-K, 26-K, 29-K, 30-K, 31-K, 33-K and

1	2-W of Jefferson Parish; Precincts 1-1, 1-2, 1-5, 1-6, 2-1, 2-2, 2-4, 2-6, 2-7, 3-1,
2	3-8, 3-9, 3-12, 3-14, 3-15, 3-18, 3-19, 3-20, 4-2, 4-3, 4-5, 4-6, 4-7, 4-8, 4-9, 4-11,
3	5-1, 5-2, 5-3, 5-5, 5-7, 5-8, 5-9, 5-10, 5-11, 5-12, 5-13, 5-15, 5-16, 6-1, 6-2, 6-4, 6-6,
4	6-7, 6-8, 6-9, 7-1, 7-2, 7-4, 7-5, 7-6, 7-7, 7-8, 7-9A, 7-10, 7-11, 7-12, 7-13, 7-14,
5	7-15, 7-16, 7-17, 7-18, 7-19, 7-20, 7-21, 7-23, 7-24, 7-25, 7-25A, 7-26, 7-27, 7-27B,
6	7-28, 7-28A, 7-29, 7-30, 7-32, 7-33, 7-35, 7-37, 7-37A, 7-40, 7-41, 7-42, 8-1, 8-2,
7	8-4, 8-6, 8-7, 8-8, 8-9, 8-12, 8-13, 8-14, 8-15, 8-19, 8-20, 8-21, 8-22, 8-23, 8-24,
8	8-25, 8-26, 8-27, 8-28, 8-30, 9-1, 9-3, 9-4, 9-5, 9-6, 9-7, 9-8, 9-9, 9-10, 9-11, 9-12,
9	9-13, 9-14, 9-15, 9-16, 9-17, 9-19, 9-21, 9-23, 9-25, 9-26, 9-28, 9-28C, 9-29, 9-30,
10	9-30A, 9-31, 9-31A, 9-31B, 9-31D, 9-32, 9-33, 9-34A, 9-35, 9-35A, 9-36, 9-36B,
11	9-37, 9-38, 9-38A, 9-39, 9-39B, 9-40, 9-40A, 9-40C, 9-41, 9-41A, 9-41B, 9-41C,
12	9-41D, 9-42, 9-42C, 9-43A, 9-43B, 9-43C, 9-43E, 9-43F, 9-43G, 9-43H, 9-43I,
13	9-43J, 9-43K, 9-43L, 9-43M, 9-43N, 9-44, 9-44A, 9-44B, 9-44D, 9-44E, 9-44F,
14	9-44G, 9-44I, 9-44J, 9-44L, 9-44M, 9-44N, 9-44O, 9-44P, 9-44Q, 9-45, 9-45A,
15	10-3, 10-6, 10-7, 10-8, 10-9, 10-11, 10-12, 10-13, 10-14, 11-2, 11-3, 11-4, 11-5,
16	11-8, 11-9, 11-10, 11-11, 11-12, 11-13, 11-14, 11-17, 12-1, 12-2, 12-3, 12-4, 12-5,
17	12-6, 12-7, 12-8, 12-9, 12-10, 12-11, 12-12, 12-13, 12-14, 12-16, 12-17, 12-19, 13-1,
18	13-2, 13-3, 13-4, 13-5, 13-6, 13-7, 13-8, 13-9, 13-10, 13-11, 13-12, 13-13, 13-14,
19	13-15, 13-16, 14-1, 14-2, 14-3, 14-4, 14-5, 14-6, 14-7, 14-8, 14-9, 14-10, 14-11,
20	14-12, 14-13A, 14-14, 14-15, 14-16, 14-17, 14-18A, 14-19, 14-20, 14-21, 14-23,
21	14-24A, 14-25, 14-26, 15-1, 15-2, 15-3, 15-5, 15-6, 15-8, 15-9, 15-10, 15-11, 15-12,
22	15-12A, 15-13, 15-13A, 15-13B, 15-14, 15-14A, 15-14B, 15-14C, 15-14D, 15-14E,
23	15-14F, 15-14G, 15-15, 15-15A, 15-15B, 15-16, 15-17, 15-17A, 15-17B, 15-18,
24	15-18A, 15-18B, 15-18C, 15-18D, 15-18E, 15-18F, 15-19, 15-19A, 15-19B,
25	15-19C, 16-1, 16-1A, 16-2, 16-3, 16-4, 16-5, 16-6, 16-7, 16-8, 16-9, 17-1, 17-2,
26	<u>17-3, 17-4, 17-5, 17-6, 17-7, 17-8, 17-9, 17-10, 17-11, 17-12, 17-13, 17-13A, 17-14,</u>
27	17-15, 17-16, 17-17 and 17-18 of Orleans Parish; Precincts 1-1, 1-2, 1-3, 1-5, 5-1,
28	5-3, 5-4, 5-5, 6-1, 6-2, 6-4 and 6-6 of St. Charles Parish; St. James Parish and St.
29	John the Baptist Parish.

1	§101.3. Assignment of districts; vacancies; elections; redistricting
2	A. Each justice of the supreme court in office on January 1, 2023, shall
3	be the justice for the district having the same designation as the district from
4	which the justice was elected and shall complete the term for which he was
5	elected.
6	B. The successor to the office of justice of the supreme court shall be
7	elected from the district assigned to that office as provided by Subsection A of
8	this Section. The election shall be from the district composed as provided by
9	<u>R.S. 13:101.2.</u>
10	Section 2. R.S. 13:101, 101.1, and 312.4 are hereby repealed.
11	Section 3.(A) The precincts referenced in this Act are those precincts identified as
12	Voting Districts (VTDs) in the 2020 Census Redistricting TIGER/Line Shapefiles for the
13	State of Louisiana as validated through the data verification program of the Louisiana House
14	of Representatives and the Louisiana Senate and available on the legislature's website on the
15	effective date of this Section.
16	(B) When a precinct referenced in this Act has been subdivided by action of the
17	parish governing authority on a nongeographic basis or subdivided by action of the parish
18	governing authority on a geographic basis in accordance with the provisions of R.S.
19	18:532.1, the enumeration in this Act of the general precinct designation shall include all
20	nongeographic and all geographic subdivisions thereof, however such subdivisions may be
21	designated.
22	(C) The territorial limits of the districts as provided in this Act shall continue in
23	effect until changed by law regardless of any subsequent change made to the precincts by
24	the parish governing authority.
25	Section 4.(A) Solely for the purposes of qualifying for election and the election of
26	a member of the Supreme Court from District 6 at the regularly scheduled election for such
27	office in 2022, the provisions of Section 1 of this Act shall become effective upon signature
28	of this Act by the governor or, if not signed by the governor, upon expiration of the time for
29	bills to become law without signature by the governor, as provided in Article III, Section 18

1

2

3

4

5

6

7

8

9

10

11

12

13

of the Constitution of Louisiana. If this Act is vetoed by the governor and subsequently approved by the legislature, the provisions of Section 1 of this Act shall become effective on the day following such approval for the purposes established in this Subsection.

- (B) For subsequent elections of members of the Supreme Court and for all other purposes, the provisions of Section 1 of this Act shall become effective on January 1, 2023.
- (C) The provisions of Section 2 of this Act shall become effective on January 1, 2023.
- (D) The provisions of this Section and Section 3 of this Act shall become effective upon signature of this Act by the governor or, if not signed by the governor, upon expiration of the time for bills to become law without signature by the governor, as provided in Article III, Section 18 of the Constitution of Louisiana. If this Act is vetoed by the governor and subsequently approved by the legislature, the provisions of this Section and Section 3 of this Act shall become effective on the day following such approval.

The original instrument was prepared by J. W. Wiley. The following digest, which does not constitute a part of the legislative instrument, was prepared by Thomas L. Tyler.

DIGEST

SB 15 Reengrossed

2022 First Extraordinary Session

Hewitt

<u>Present constitution</u> (Const. Art. V, §3) provides the supreme court must be composed of a chief justice and six associate justices.

<u>Present constitution</u> (Const. Art. V, §4) provides the state must be divided into at least six supreme court districts, and at least one judge shall be elected from each. Further provides the districts and the number of judges assigned to each on the effective date of this constitution are retained, subject to change by law enacted by two-thirds of the elected members of each house of the legislature.

Proposed law redraws district boundaries for the seven Supreme Court districts.

<u>Proposed law</u> provides the district boundaries will be effective upon signature of the governor or lapse of time for gubernatorial action for the purposes of qualifying for election and the election of a member of the Supreme Court from District 6 at the regularly scheduled election for such office in 2022.

<u>Proposed law</u> provides that each justice in office on January 1, 2023, be the justice for the district having the same designation as the district from which the justice was elected and shall complete the term for which he was elected. Provides that the successor to the office of justice of the supreme court be elected from the district assigned to that office as provided in <u>proposed law</u> and that election be from the district composed as provided by R.S. 13:101.2.

Proposed law provides for subsequent elections of members of the Supreme Court and for

Coding: Words which are struck through are deletions from existing law; words in **boldface type and underscored** are additions.

all other purposes an effective date of January 1, 2023, at which time <u>present law</u> is repealed and proposed districts are effective for all other purposes.

<u>Proposed law</u> repeals <u>present law</u> that provides for an additional judgeship for the Court of Appeals for the Fourth Circuit who is assigned to the Louisiana Supreme Court.

<u>Proposed law</u> specifies that precincts referenced in district descriptions are those precincts identified as Voting Districts (VTDs) in the 2020 Census Redistricting TIGER/Line Shapefiles for the state of La. as validated through the data verification program of the La. legislature. Also specifies that if any such precinct has been subdivided by action of the parish governing authority on a nongeographic basis or subdivided by action of the parish governing authority on a geographic basis in accordance with <u>present law</u>, the enumeration of the general precinct designation shall include all nongeographic and all geographic subdivisions thereof. Further provides that the territorial limits of the districts as enacted shall continue in effect without change regardless of any subsequent change made to the precincts by the parish governing authority.

Population data in the summaries accompanying this digest are derived from 2020 Census Redistricting Data (Public Law 94-171), Summary File for Louisiana. Population data, statistical information, and maps are supplied for purposes of information and analysis and comprise no part of proposed law.

(Adds R.S. 13:101.2 and 101.3; repeals R.S. 13:101, 101.1, and 312.4)

Summary of Amendments Adopted by Senate

<u>Committee Amendments Proposed by Senate Committee on Senate and Governmental Affairs to the original bill</u>

1. Makes technical changes to district boundaries.

Senate Floor Amendments to reengrossed bill

1. Clarifies assignment of districts for justices of the supreme court.

Plan Statistics

<u>Districts:</u>	# of Members	Actual Popul	ation	Ideal Population	Absolute Deviation	Relative Deviation
District 1	1	696		665,393	30,993	4.658%
District 2	1	638		665,393	-27,331	-4.107%
District 3	1	673	,209	665,393	7,816	1.175%
District 4	1	682	,149	665,393	16,756	2.518%
District 5	1	672	,701	665,393	7,308	1.098%
District 6	1	662	,694	665,393	-2,699	-0.406%
District 7	1	632	,556	665,393	-32,837	-4.935%
Grand Total:	7	4,657,	757	4,657,751		
Ideal Population	Per Member:	665393			Ideal -	Actual: -6
Number of Distric	ts for Plan Type:	7			Rem	ainder: 6
Range of District	Populations:	632,556	to	696,386	Unassigned Popu	ulation: 0
Absolute Mean D	eviation:	9,119				
Absolute Range:		-32,837	to	30,993		
Absolute Overal	l Range:	63,830				
Relative Mean De	eviation:	2.70%				
Relative Range:		-4.93%	to	4.66%		
Relative Overall	Range:	9.59%				

Total Population

	Total Population	Total White	Total Black	Total Asian	Total American Indian	Total Other	Total Hispanic	VAP Total	VAP White	VAP Black	VAP Asian	VAP American Indian	VAP Other	VAP Hispanic Total	
District 1	696,386	471,380	129,637	19,506	13,008	62,855	76,649	540,582	379,653	91,754	14,390	9,704	45,081	53,850	
	100.000%	67.689%	18.616%	2.801%	1.868%	9.026%	11.007%	100.000%	70.230%	16.973%	2.662%	1.795%	8.339%	9.961%	
District 2	638,062	363,417	223,184	10,556	16,174	24,731	31,131	485,271	287,725	160,308	7,675	12,115	17,448	21,355	
	100.000%	56.956%	34.978%	1.654%	2.535%	3.876%	4.879%	100.000%	59.292%	33.035%	1.582%	2.497%	3.596%	4.401%	
District 3	673,209	441,558	180,330	13,469	8,974	28,878	34,052	507,458	345,075	126,373	9,662	6,611	19,737	22,662	
	100.000%	65.590%	26.787%	2.001%	1.333%	4.290%	5.058%	100.000%	68.001%	24.903%	1.904%	1.303%	3.889%	4.466%	
District 4	682,149	404,221	237,283	8,468	11,745	20,432	24,767	526,654	323,419	172,237	6,496	8,934	15,568	18,486	
	100.000%	59.257%	34.785%	1.241%	1.722%	2.995%	3.631%	100.000%	61.410%	32.704%	1.233%	1.696%	2.956%	3.510%	
District 5	672,701	374,077	228,675	19,802	9,284	40,863	47,198	514,133	297,908	166,318	14,783	7,049	28,075	31,901	
	100.000%	55.608%	33.994%	2.944%	1.380%	6.074%	7.016%	100.000%	57.944%	32.349%	2.875%	1.371%	5.461%	6.205%	
District 6	662,694	409,128	179,304	14,742	21,256	38,264	46,709	502,743	324,671	126,442	10,667	14,671	26,292	31,206	
	100.000%	61.737%	27.057%	2.225%	3.208%	5.774%	7.048%	100.000%	64.580%	25.150%	2.122%	2.918%	5.230%	6.207%	
District 7	632,556	193,871	364,706	20,745	6,619	46,615	62,043	493,707	166,060	272,337	16,743	5,156	33,411	44,202	
	100.000%	30.649%	57.656%	3.280%	1.046%	7.369%	9.808%	100.000%	33.635%	55.162%	3.391%	1.044%	6.767%	8.953%	
Grand Total	4,657,757 100.000%	2,657,652 57.059%	1,543,119 33.130%	107,288 2.303%	87,060 1.869%	262,638 5.639%	322,549 6.925%	3,570,548 100.000%	2,124,511 59.501%	1,115,769 31.249%	80,416 2.252%	64,240 1.799%	185,612 5.198%	223,662 6.264%	

Voter Registration

	Reg Total Dec 2021	Reg White Dec 2021	Reg Black Dec 2021	Reg Other Dec 2021	Reg Dem Total Dec 2021	Reg Rep Total Dec 2021	Reg Other Total Dec 2021	
District 1	440,636	339,725	66,194	34,717	125,844	186,564	128,228	
	81.511%	77.099%	15.022%	7.879%	28.560%	42.340%	29.101%	
District 2	384,882	239,242	127,302	18,338	149,587	138,051	97,244	
	79.313%	62.160%	33.076%	4.765%	38.866%	35.868%	25.266%	
District 3	413,430	296,485	99,614	17,331	146,990	154,340	112,100	
	81.471%	71.713%	24.095%	4.192%	35.554%	37.332%	27.115%	
District 4	427,371	274,443	140,618	12,310	167,690	157,508	102,173	
	81.148%	64.217%	32.903%	2.880%	39.238%	36.855%	23.907%	
District 5	409,965	257,014	130,531	22,420	157,471	142,889	109,605	
	79.739%	62.692%	31.840%	5.469%	38.411%	34.854%	26.735%	
District 6	410,960	285,272	102,871	22,817	156,203	142,473	112,284	
	81.744%	69.416%	25.032%	5.552%	38.009%	34.668%	27.322%	
District 7	407,102	135,808	235,618	35,676	257,219	46,955	102,928	
	82.458%	33.360%	57.877%	8.763%	63.183%	11.534%	25.283%	
Grand Total	2,894,346	1,827,989	902,748	163,609	1,161,004	968,780	764,562	

Splits

					Total						VAP						
	Total	Total	Total	Total	American	Total	\/AB.T. ()	\/A D \A/II : (\/A D DI _ I	\/A.D. A. :	American	\/A D O(I	Reg Total		Reg Black	Reg Other	
	Population	White	Black	Asian	Indian	Other	VAP Total	VAP White	VAP Black	VAP Asian	Indian	VAP Other	Dec 2021	Dec 2021	Dec 2021	Dec 2021	
District 1																	
*Jefferson	223,779	143,880	28,740	11,164	3,815	36,180	179,385	120,653	21,023	8,447	2,888	26,374	136,815	107,383	11,373	18,059	
*Orleans	18,497	15,053	910	839	209	1,486	14,064	11,626	650	586	158	1,044	12,878	11,243	487	1,148	
St. Helena	10,920	4,527	6,031	39	134	189	8,463	3,805	4,371	28	109	150	8,321	3,628	4,565	128	
St. Tammany	264,570	196,641	38,643	5,774	5,660	17,852	202,228	154,621	26,761	4,075	4,161	12,610	178,779	145,724	21,142	11,913	
Tangipahoa	133,157	81,336	41,879	1,474	2,454	6,014	101,491	65,205	29,217	1,100	1,827	4,142	76,256	52,912	20,525	2,819	
Washington	45,463	29,943	13,434	216	736	1,134	34,951	23,743	9,732	154	561	761	27,587	18,835	8,102	650	
District 1	696,386	471,380	129,637	19,506	13,008	62,855	540,582	379,653	91,754	14,390	9,704	45,081	440,636	339,725	66,194	34,717	
	100.000%	67.689%	18.616%	2.801%	1.868%	9.026%	100.000%	70.230%	16.973%	2.662%	1.795%	8.339%	81.511%	77.099%	15.022%	7.879%	
District 2																	
Allen	22,750	16,327	4,490	246	947	740	17,510	12,751	3,275	182	646	656	12,201	9,478	2,217	506	
Beauregard	36,549	29,529	4,649	402	1,052	917	27,489	22,304	3,495	269	773	648	22,294	18,771	2,369	1,154	
Bossier	128,746	81,052	32,551	3,492	3,273	8,378	95,876	62,931	22,440	2,448	2,477	5,580	69,743	50,861	14,838	4,044	
Caddo	237,848	103,457	119,304	4,034	3,840	7,213	182,407	85,059	86,359	3,008	2,958	5,023	151,296	73,113	71,249	6,934	
De Soto	26,812	15,284	9,973	117	740	698	20,440	11,909	7,425	86	557	463	18,713	11,330	6,810	573	
Evangeline	32,350	21,354	9,235	241	280	1,240	24,408	16,460	6,483	187	217	1,061	20,553	14,566	5,643	344	
Natchitoches	37,515	19,361	15,725	255	861	1,313	29,349	16,010	11,415	198	683	1,043	23,107	12,850	9,224	1,033	
Red River	7,620	4,195	3,106	25	171	123	5,714	3,338	2,164	3	116	93	5,631	3,130	2,418	83	
Sabine	22,155	15,036	3,861	94	2,723	441	17,064	12,054	2,655	66	1,970	319	14,547	11,023	2,184	1,340	
Vernon	48,750	35,087	7,611	1,442	1,600	3,010	36,261	26,765	5,133	1,074	1,160	2,129	24,060	19,182	3,011	1,867	
Webster	36,967	22,735	12,679	208	687	658	28,753	18,144	9,464	154	558	433	22,737	14,938	7,339	460	
District 2	638,062 100.000%	363,417 56.956%	223,184 34.978%	10,556 1.654%	16,174 2.535%	24,731 3.876%	485,271 100.000%	287,725 59.292%	160,308 33.035%	7,675 1.582%	12,115 2.497%	17,448 3.596%	384,882 79.313%	239,242 62.160%	127,302 33.076%	18,338 4.765%	
District 3	100.000 /6	30.930 /6	34.97076	1.034 /0	2.333 //	3.07070	100.000 /6	39.292 /6	33.033 /6	1.302 /6	2.431 /0	3.390 /6	19.515/6	02.10076	33.07076	4.70376	
Acadia	57,576	44,480	10,864	238	573	1,421	42,943	34,071	7,383	173	400	916	37,678	30,555	6,407	716	
Calcasieu	216,785	139,772	59,386	4,702	3,536	9,389	163,166	108,789	41,898	3,359	2,604	6,516	120,511	85,659	29,513	5,339	
Cameron	5,617	5,232	125	30	75	155	4,358	4,100	79	23	47	109	4,789	4,610	88	91	
Jefferson Davis	•	25,066	5,837	183	472	692	24,039	19,121	4,006	111	325	476	20,013	16,350	3,202	461	
Lafayette	241,753	153,363	65,136	6,454	3,210	13,590	183,875	121,608	45,917	4,664	2,387	9,299	153,493	108,645	36,481	8,367	
*St. Landry	61,869	29,168	30,172	415	485	1,629	46,065	23,023	21,303	295	360	1,084	40,177	20,161	18,929	1,087	
Vermilion	57,359	44,477	8,810	1,447	623	2,002	43,012	34,363	5,787	1,037	488	1,337	36,769	30,505	4,994	1,270	
District 3	673,209	441,558	180,330	13,469	8,974	28,878	507,458	345,075	126,373	9,662	6,611	19,737	413,430	296,485	99,614	17,331	
	100.000%	65.590%	26.787%	2.001%	1.333%	4.290%	100.000%	68.001%	24.903%	1.904%	1.303%	3.889%	81.471%	71.713%	24.095%	4.192%	
District 4																	
Avoyelles	39,693	25,625	11,678	434	767	1,189	30,578	20,269	8,311	379	570	1,049	23,426	16,534	6,294	598	
Bienville	12,981	6,950	5,600	57	207	167	10,073	5,486	4,284	30	162	111	8,847	4,843	3,917	87	
	•	•	•				•	•	•				•	•	•		

Splits

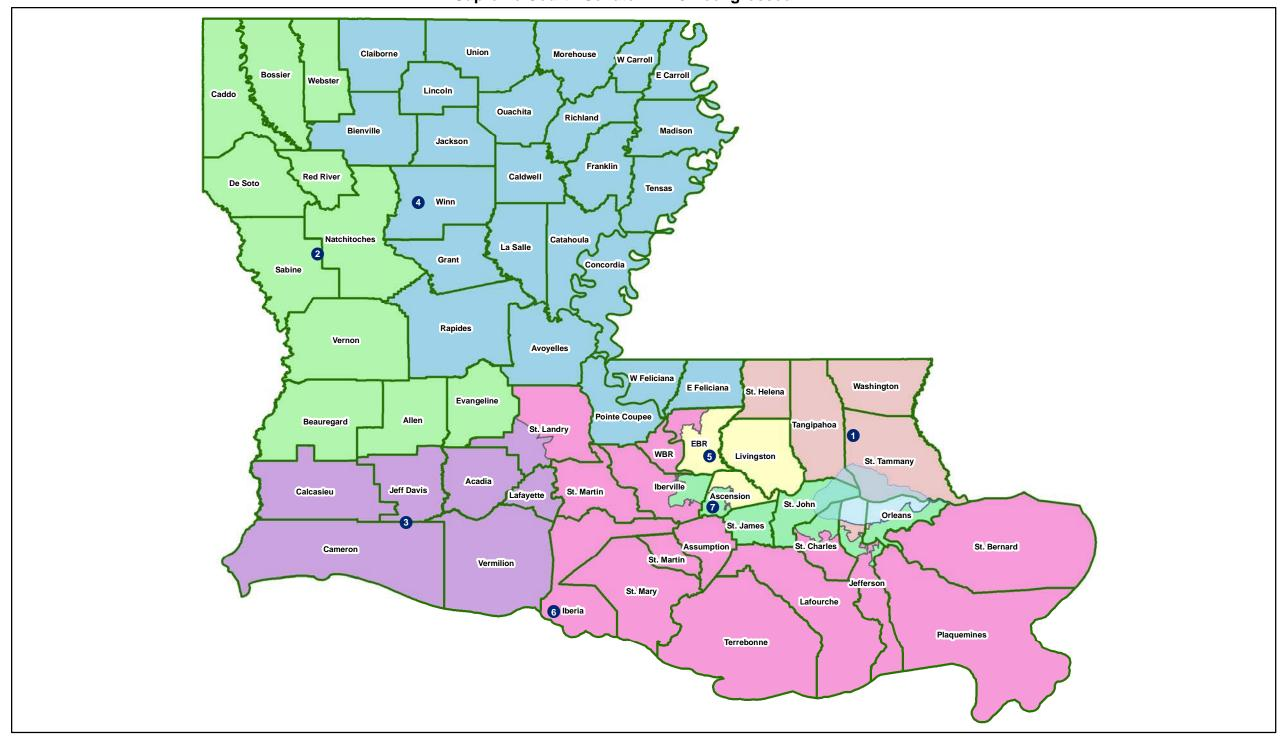
					Total						VAP						
	Total Population	Total White	Total Black	Total Asian	American Indian	Total Other	VAP Total	VAP White	VAP Black	VAP Asian	American Indian	VAP Other	Reg Total Dec 2021	Reg White Dec 2021	Reg Black Dec 2021	Reg Other Dec 2021	
District 4																	
Caldwell	9,645	7,646	1,632	51	150	166	7,478	5,969	1,224	46	116	123	6,031	5,124	818	89	
Catahoula	8,906	5,776	2,395	46	119	570	6,951	4,557	1,736	33	87	538	6,467	4,639	1,770	58	
Claiborne	14,170	7,263	6,360	88	185	274	11,507	6,258	4,824	55	140	230	8,598	4,632	3,820	146	
Concordia	18,687	10,275	7,725	122	233	332	14,217	8,108	5,613	100	167	229	11,964	7,222	4,540	202	
East Carroll	7,459	2,054	5,272	29	43	61	5,901	1,773	4,043	19	27	39	4,709	1,306	3,359	44	
East Feliciana	19,539	11,516	7,341	91	262	329	16,183	9,740	5,918	61	198	266	13,600	7,959	5,186	455	
Franklin	19,774	12,492	6,802	70	205	205	15,028	9,901	4,779	44	153	151	13,159	9,015	4,034	110	
Grant	22,169	17,709	3,335	133	644	348	17,527	13,964	2,717	97	507	242	12,688	11,174	1,176	338	
Jackson	15,031	9,967	4,166	175	255	468	11,783	7,967	3,125	140	174	377	9,449	6,647	2,610	192	
La Salle	14,791	11,348	1,422	283	372	1,366	11,563	8,636	1,065	264	271	1,327	8,792	7,978	637	177	
Lincoln	48,396	26,034	19,364	892	662	1,444	38,655	21,306	15,119	744	526	960	25,649	15,672	9,016	961	
Madison	10,017	3,475	6,363	20	59	100	7,435	2,906	4,391	9	48	81	7,278	2,494	4,674	110	
Morehouse	25,629	12,281	12,484	160	370	334	20,062	10,095	9,300	117	279	271	16,922	8,505	8,131	286	
Ouachita	160,368	88,545	61,217	2,788	2,661	5,157	120,200	69,974	42,290	2,118	2,059	3,759	99,752	60,515	35,658	3,579	
Pointe Coupee	20,758	12,395	7,504	107	159	593	16,250	10,108	5,502	91	119	430	14,675	9,320	5,121	234	
Rapides	130,023	77,510	42,592	2,428	3,102	4,391	98,792	61,373	30,205	1,786	2,334	3,094	80,176	52,832	23,775	3,569	
Richland	20,043	11,785	7,603	83	258	314	15,383	9,338	5,546	66	203	230	13,662	8,470	4,961	231	
Tensas	4,147	1,744	2,312	23	26	42	3,235	1,446	1,728	12	23	26	3,455	1,503	1,917	35	
Union	21,107	14,460	5,224	62	338	1,023	16,632	11,807	3,861	39	254	671	15,221	11,066	3,692	463	
West Carroll	9,751	7,894	1,425	27	180	225	7,532	6,223	1,010	20	136	143	7,038	5,913	1,040	85	
West Feliciana	15,310	10,883	3,740	89	225	373	12,783	9,283	2,951	56	174	319	7,407	5,092	2,180	135	
Winn	13,755	8,594	3,727	210	263	961	10,906	6,932	2,695	170	207	902	8,406	5,988	2,292	126	
District 4	682,149 100.000%	404,221 59.257%	237,283 34.785%	8,468 1.241%	11,745 1.722%	20,432 2.995%	526,654 100.000%	323,419 61.410%	172,237 32.704%	6,496 1.233%	8,934 1.696%	15,568 2.956%	427,371 81.148%	274,443 64.217%	140,618 32.903%	12,310 2.880%	
District 5																	
*Ascension	102,358	74,172	16,823	2,124	1,779	7,460	74,112	55,374	11,283	1,379	1,240	4,836	64,857	51,993	9,199	3,665	
*East Baton Ro		183,050	199,194	15,981	4,394	25,442	334,880	154,102	146,899	12,305	3,498	18,076	260,540	128,959	115,907	15,674	
Livingston	142,282	116,855	12,658	1,697	3,111	7,961	105,141	88,432	8,136	1,099	2,311	5,163	84,568	76,062	5,425	3,081	
District 5	672,701 100.000%	374,077 55.608%	228,675 33.994%	19,802 2.944%	9,284 1.380%	40,863 6.074%	514,133 100.000%	297,908 57.944%	166,318 32.349%	14,783 2.875%	7,049 1.371%	28,075 5.461%	409,965 79.739%	257,014 62.692%	130,531 31.840%	22,420 5.469%	
District 6					-											-	
Assumption	21,039	13,722	6,220	96	258	743	16,616	11,145	4,707	57	197	510	14,439	9,700	4,510	229	
*East Baton Ro		13,019	14,204	444	333	720	20,732	9,779	9,891	294	249	519	18,724	9,273	8,768	683	
Iberia	69,929	39,206	24,556	2,123	794	3,250	52,791	31,295	17,069	1,562	581	2,284	44,526	28,287	14,352	1,887	
*Iberville	14,286	9,480	4,168	72	175	391	11,471	7,841	3,123	52	146	309	10,453	7,304	2,949	200	

Splits

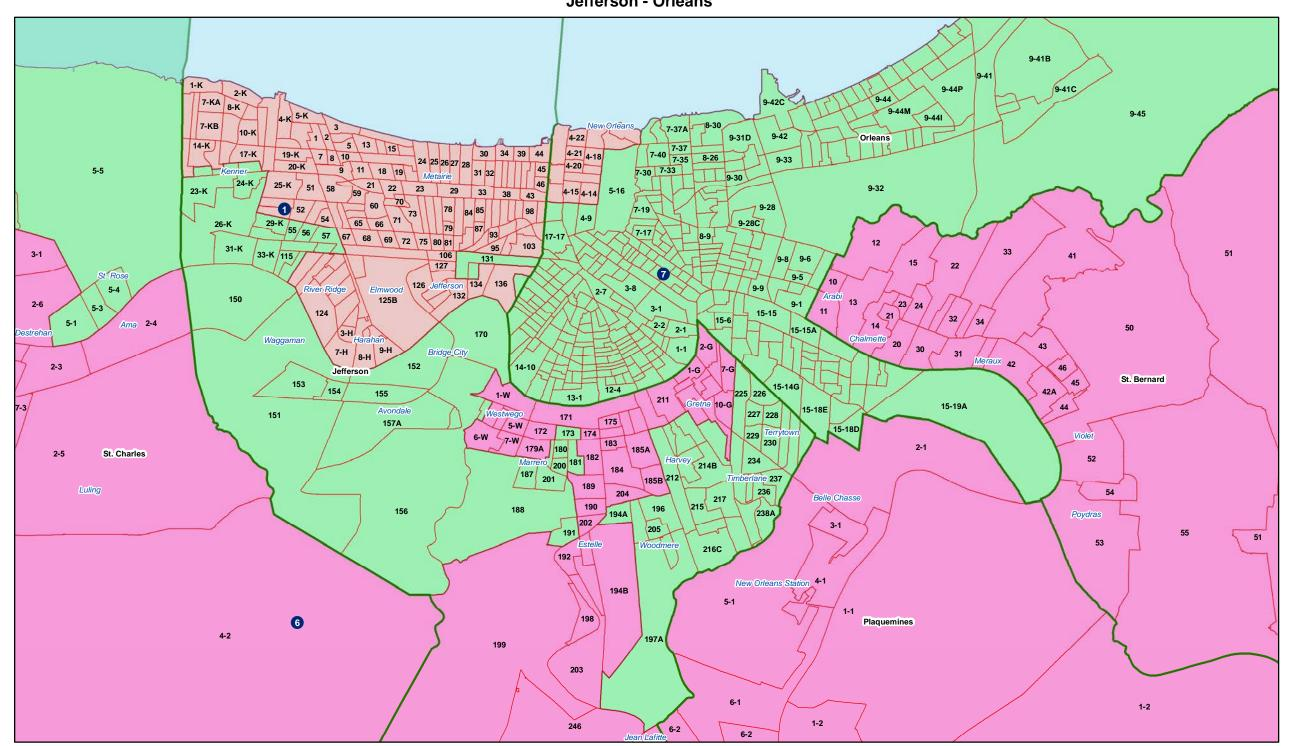
Plan: Senate Bill 15 Reengrossed

					Total						VAP						
	Total Population	Total White	Total Black	Total Asian	American Indian	Total Other	VAP Total	VAP White	VAP Black	VAP Asian	American Indian	VAP Other	Reg Total Dec 2021	Reg White Dec 2021	Reg Black Dec 2021	Reg Other Dec 2021	
District 6																	
*Jefferson	71,039	39,795	18,226	4,199	1,850	6,969	56,209	33,138	13,514	3,203	1,424	4,930	43,495	28,606	9,933	4,956	
Lafourche	97,557	71,710	15,855	1,025	4,224	4,743	74,619	56,838	11,077	738	2,777	3,189	58,278	48,467	7,164	2,647	
Plaquemines	23,515	14,287	5,428	1,317	697	1,786	17,334	10,856	3,857	925	500	1,196	13,908	9,513	3,134	1,261	
St. Bernard	43,764	24,497	12,309	1,381	947	4,630	31,775	18,992	7,944	982	688	3,169	25,653	18,233	5,497	1,923	
*St. Charles	34,222	24,520	6,445	539	655	2,063	25,494	18,952	4,308	348	463	1,423	22,988	17,979	3,785	1,224	
*St. Landry	20,671	14,443	5,664	84	151	329	15,746	11,186	4,194	58	91	217	14,305	9,932	4,076	297	
St. Martin	51,767	33,259	15,921	597	539	1,451	39,404	26,278	11,293	407	413	1,013	35,120	23,934	10,381	805	
St. Mary	49,406	26,949	15,991	835	1,670	3,961	37,521	21,594	11,520	593	1,173	2,641	30,210	18,712	9,891	1,607	
Terrebonne	109,580	69,934	23,147	1,743	8,637	6,119	82,505	55,631	15,796	1,239	5,750	4,089	61,720	45,395	11,566	4,759	
West Baton R	ouge 27,199	14,307	11,170	287	326	1,109	20,526	11,146	8,149	209	219	803	17,141	9,937	6,865	339	
District 6	662,694 100.000%	409,128 61.737%	179,304 27.057%	14,742 2.225%	21,256 3.208%	38,264 5.774%	502,743 100.000%	324,671 64.580%	126,442 25.150%	10,667 2.122%	14,671 2.918%	26,292 5.230%	410,960 81.744%	285,272 69.416%	102,871 25.032%	22,817 5.552%	
District 7																	
*Ascension	24,142	6,969	15,393	176	225	1,379	17,845	5,762	10,856	135	150	942	15,060	4,807	9,615	638	
*Iberville	15,955	5,353	9,562	130	99	811	12,615	4,621	7,109	97	75	713	10,009	2,828	6,948	233	
*Jefferson	145,963	37,260	79,251	7,661	2,021	19,770	109,060	30,344	57,638	6,042	1,523	13,513	82,791	23,627	48,270	10,894	
*Orleans	365,500	111,409	218,059	12,017	3,457	20,558	292,132	98,626	165,418	9,934	2,790	15,364	243,366	80,743	141,038	21,585	
*St. Charles	18,327	9,030	7,483	298	270	1,246	14,047	7,202	5,582	181	204	878	11,997	6,330	5,012	655	
St. James	20,192	9,973	9,762	60	82	315	15,505	7,883	7,297	31	64	230	14,966	7,254	7,501	211	
St. John the E	3aptist 42,477	13,877	25,196	403	465	2,536	32,503	11,622	18,437	323	350	1,771	28,913	10,219	17,234	1,460	
District 7	632,556 100.000%	193,871 30.649%	364,706 57.656%	20,745 3.280%	6,619 1.046%	46,615 7.369%	493,707 100.000%	166,060 33.635%	272,337 55.162%	16,743 3.391%	5,156 1.044%	33,411 6.767%	407,102 82.458%	135,808 33.360%	235,618 57.877%	35,676 8.763%	

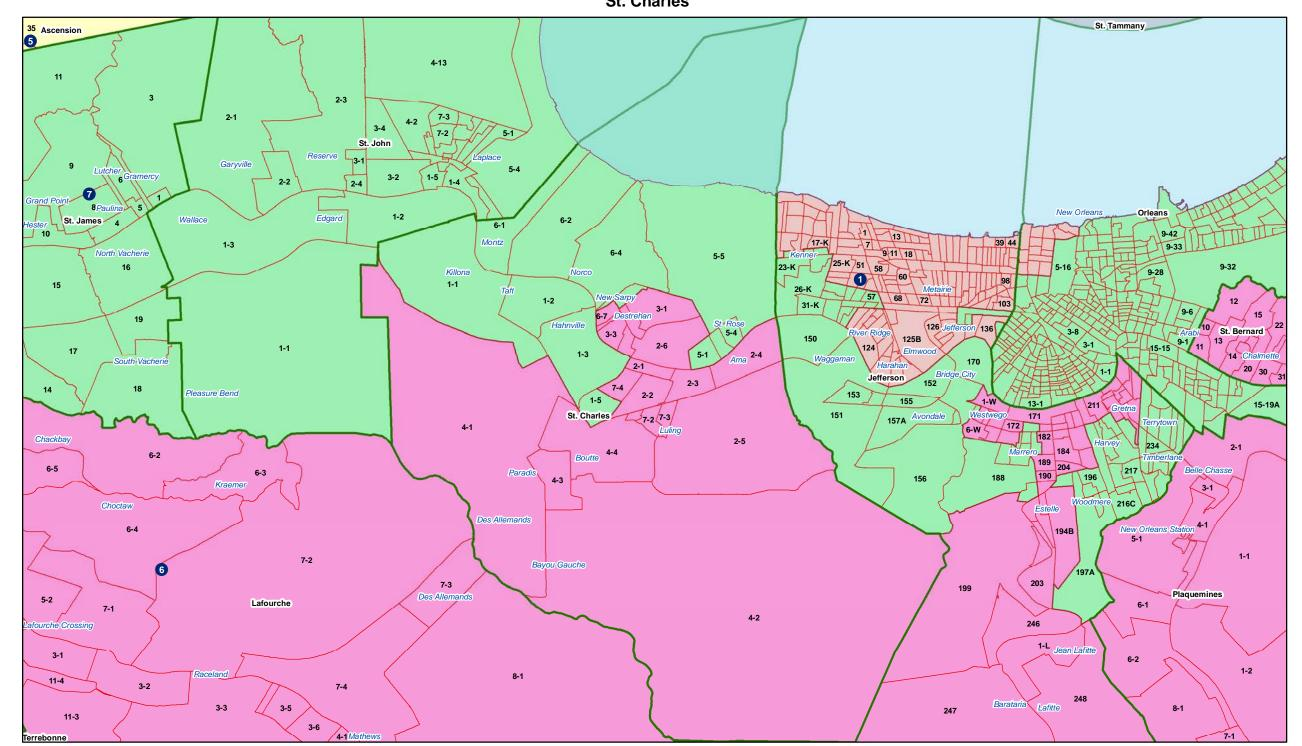
Supreme Court - Senate Bill 15 Reengrossed



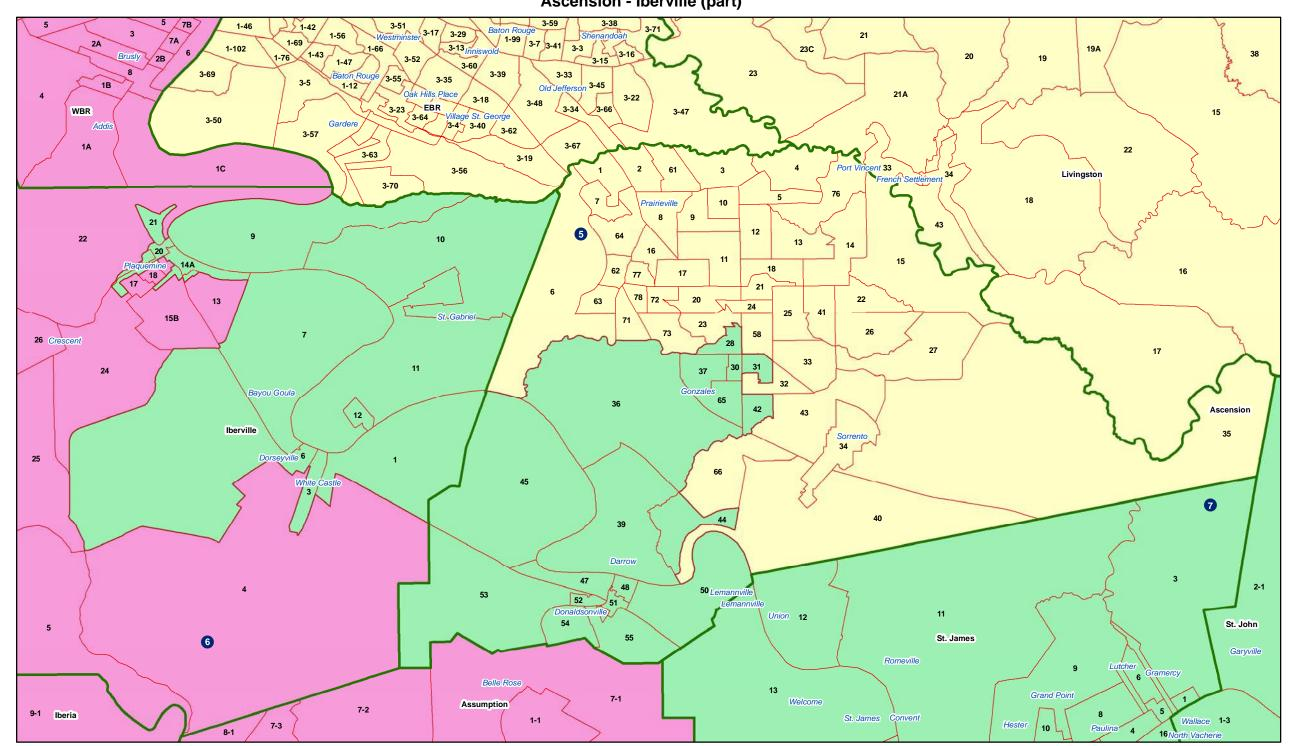
Supreme Court - Senate Bill 15 Reengrossed Jefferson - Orleans



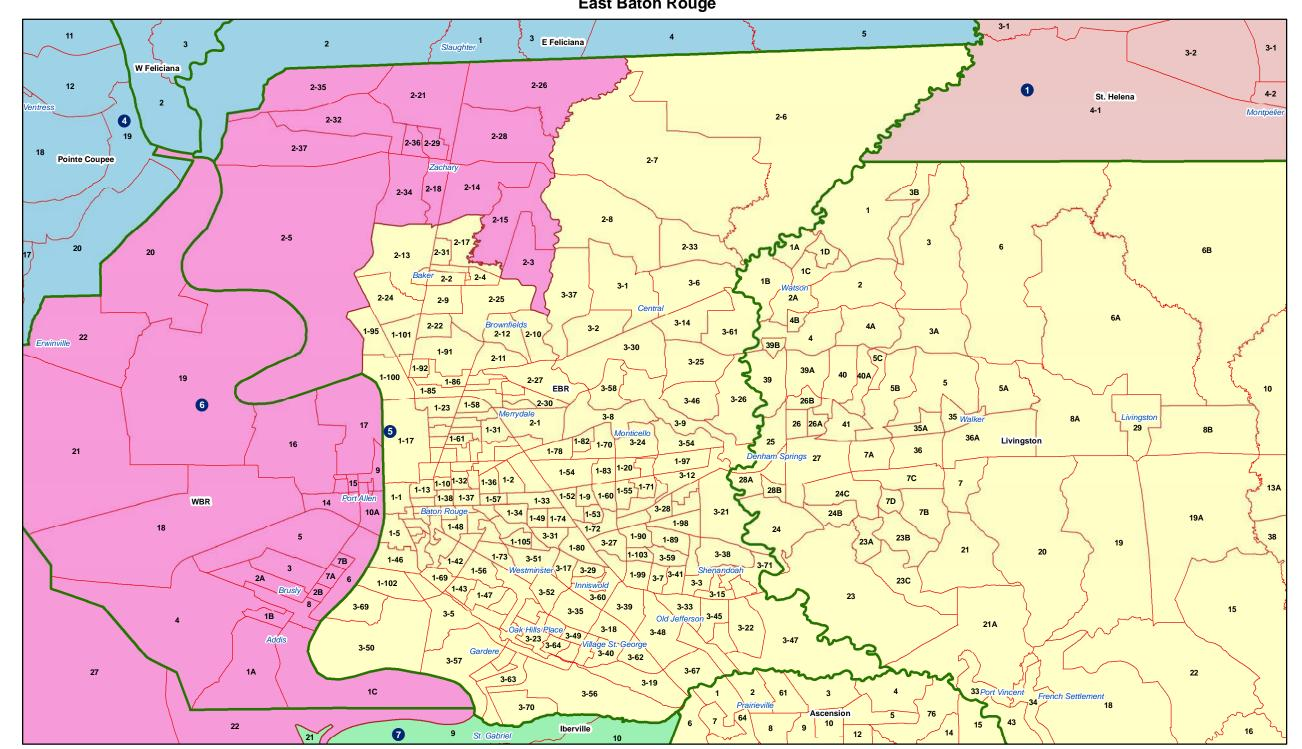
Supreme Court - Senate Bill 15 Reengrossed St. Charles



Supreme Court - Senate Bill 15 Reengrossed Ascension - Iberville (part)



Supreme Court - Senate Bill 15 Reengrossed East Baton Rouge



Supreme Court - Senate Bill 15 Reengrossed St. Landry

