2024 First Extraordinary Session

HOUSE BILL NO. 7

BY REPRESENTATIVE MELERINE

### JUDGES/SUPREME COURT: Provides relative to supreme court districts (Item #3)

1	AN ACT
2	To enact R.S. 13:101.2 and 101.3 and to repeal R.S. 13:101, 101.1, and 312.4, relative to the
3	supreme court; to provide relative to redistricting supreme court justice districts into
4	nine districts; to provide for the filling of vacancies; to eliminate statutory provisions
5	for a temporary additional judgeship for the Court of Appeal for the Fourth Circuit
6	and such judge's appointment to the supreme court; and to provide for related
7	matters.
8	Be it enacted by the Legislature of Louisiana:
9	Section 1. R.S. 13:101.2 and 101.3 are hereby enacted to read as follows:
10	<u>§101.2.</u> Supreme court districts; justices
11	The state shall be divided into nine supreme court districts. The supreme
12	court shall be composed of one justice elected from each of the nine districts as set
13	forth below:
14	(1) District 1 is composed of Plaquemines Parish; St. Bernard Parish;
15	St. Tammany Parish; Tangipahoa Parish; and Washington Parish.
16	(2) District 2 is composed of Avoyelles Parish; Concordia Parish; Precincts
17	<u>1-1, 1-2, 1-3, 1-4, 1-5, 1-6, 1-9, 1-10, 1-11, 1-13, 1-14, 1-15, 1-16, 1-17, 1-18, 1-19,</u>
18	<u>1-20, 1-21, 1-22, 1-23, 1-24, 1-25, 1-26, 1-27, 1-28, 1-29, 1-30, 1-31, 1-32, 1-36,</u>
19	<u>1-37, 1-38, 1-45, 1-46, 1-50, 1-51, 1-52, 1-53, 1-54, 1-55, 1-58, 1-60, 1-61, 1-62,</u>
20	1-63, 1-66, 1-67, 1-68, 1-70, 1-71, 1-72, 1-73, 1-77, 1-78, 1-81, 1-82, 1-83, 1-84,

### Page 1 of 7

CODING: Words in struck through type are deletions from existing law; words <u>underscored</u> are additions.

1	1-85, 1-86, 1-87, 1-88, 1-91, 1-92, 1-93, 1-94, 1-95, 1-96, 1-97, 1-100, 1-101, 1-102,
2	1-104, 2-1, 2-2, 2-3, 2-4, 2-5, 2-9, 2-10, 2-11, 2-12, 2-13, 2-14, 2-15, 2-16, 2-17,
3	2-18, 2-19, 2-20, 2-21, 2-22, 2-23, 2-24, 2-25, 2-26, 2-27, 2-28, 2-29, 2-30, 2-31,
4	2-32, 2-34, 2-35, 2-36, 2-37, 2-38, 3-8, 3-11, 3-12, 3-18, 3-21, 3-24, 3-27, 3-32, 3-35,
5	3-39, 3-42, 3-52, 3-54, 3-55, 3-60, 3-72, and 3-74 of East Baton Rouge Parish; East
6	Carroll Parish; East Feliciana Parish; Madison Parish; Precincts 3, 10, 11, 12, 13, 14,
7	15, 16, 17, 18, 19, 20, 21, 22, 23, 24, 30, 65, 65A, 66, 67, 68, 69, 70, 72, 73, 74, and
8	79 of Ouachita Parish; Pointe Coupee Parish; Precincts C1, C2, C3, C4, C5, C6, C7,
9	<u>C8, C9, C10, C11-A, C11-B, C14, C15, C18, C19, C20, C21, C24, C25, C28, C39,</u>
10	C40, N10, and N27 of Rapides Parish; Richland Parish; St. Helena Parish; Tensas
11	Parish; and West Feliciana Parish.
12	(3) District 3 is composed of Acadia Parish; Allen Parish; Beauregard Parish;
13	Calcasieu Parish; Cameron Parish; Evangeline Parish; Jefferson Davis Parish;
14	St. Landry Parish; and Vermilion Parish.
15	(4) District 4 is composed of Bienville Parish; Caldwell Parish; Catahoula
16	Parish; Claiborne Parish; Franklin Parish; Grant Parish; Jackson Parish; La Salle
17	Parish; Lincoln Parish; Morehouse Parish; Natchitoches Parish; Precincts 1, 1A, 2,
18	<u>4, 5, 6, 7, 8, 9, 9A, 25, 26, 27, 28, 31, 32, 33, 34, 35, 36, 37, 38, 39, 40, 41, 42, 43,</u>
19	<u>44, 44A, 45, 46, 47, 48, 49, 50, 51, 51A, 52, 52A, 53, 54, 55, 56, 56A, 57, 58, 59, 60,</u>
20	61, 62, 63, 64, 71, 75, 76, 77, and 78 of Ouachita Parish; Precincts C13, C17, C22,
21	C23, C26, C27, C30, C31, C32, C33, C34, C35, C36, C37-A, C37-B, C38-A, C38-B,
22	C41, C42, N1, N2, N3, N4, N5, N6, N7, N8, N9, N11, N12, N13-A, N13-B, N14-A,
23	<u>N14-B, N15, N16, N17, N18-A, N18-B, N19, N20, N21, N22, N23, N24, N25, N26,</u>
24	N28, N29, S1, S2, S4, S5, S6A, S6B, S7, S8, S9, S10, S11, S13, S14, S15, S16, S17,
25	S18, S19, S20, S21, S22, S23, S24, S25, S26, S27, S28, and S29 of Rapides Parish;
26	Red River Parish; Union Parish; West Carroll Parish; and Winn Parish.
27	(5) District 5 is composed of Ascension Parish; Precincts 1-7, 1-8, 1-12,
28	1-33, 1-34, 1-35, 1-39, 1-40, 1-41, 1-42, 1-43, 1-44, 1-47, 1-48, 1-49, 1-56, 1-57,
29	1-59, 1-64, 1-65, 1-69, 1-74, 1-75, 1-76, 1-79, 1-80, 1-89, 1-90, 1-98, 1-99, 1-103,

HLS 241ES-21

1	1-105, 1-107, 2-6, 2-7, 2-8, 2-33, 3-1, 3-2, 3-3, 3-4, 3-5, 3-6, 3-7, 3-9, 3-10, 3-13,
2	3-14, 3-15, 3-16, 3-17, 3-19, 3-20, 3-22, 3-23, 3-25, 3-26, 3-28, 3-29, 3-30, 3-31,
3	3-33, 3-34, 3-36, 3-37, 3-38, 3-40, 3-41, 3-43, 3-44, 3-45, 3-46, 3-47, 3-48, 3-49,
4	3-50, 3-51, 3-53, 3-56, 3-57, 3-58, 3-59, 3-61, 3-62, 3-63, 3-64, 3-65, 3-66, 3-67,
5	3-68, 3-69, 3-70, 3-71, 3-73, 3-75, and 3-76 of East Baton Rouge Parish; Iberville
6	Parish; Livingston Parish; and West Baton Rouge Parish.
7	(6) District 6 is composed of Precincts 1, 2, 3, 4, 5, 7, 8, 9, 10, 11, 12, 13, 14,
8	15, 16, 17, 18, 19, 20, 21, 22, 23, 24, 25, 26, 27, 28, 29, 30, 31, 32, 33, 34, 35, 36, 37,
9	38, 39, 40, 41, 42, 43, 44, 45, 46, 51, 52, 53, 54, 55, 56, 57, 58, 59, 60, 61, 62, 63, 64,
10	<u>65, 66, 67, 68, 69, 70, 71, 72, 73, 74, 75, 76, 77, 78, 79, 80, 81, 82, 83, 84, 85, 86, 87,</u>
11	88, 89, 90, 91, 92, 93, 94, 95, 96, 97, 98, 99, 100, 101, 102, 103, 104, 105, 106, 108,
12	<u>115, 116, 117, 118, 119, 120, 121, 122, 123, 124, 125A, 125B, 126, 127, 128, 129,</u>
13	<u>130, 131, 132, 133, 134, 136, 138, 150, 151, 152, 153, 154, 155, 156, 157A, 157B,</u>
14	<u>170, 183, 184, 185A, 188, 189, 190, 191, 192, 193A, 193B, 194A, 194B, 197A,</u>
15	<u>197B, 198, 199, 202, 203, 204, 216B, 216C, 225, 226, 227, 228, 229, 230, 231,</u>
16	<u>232A, 232B, 234, 235, 236, 237, 238A, 238B, 246, 247, 248, 1-G, 2-G, 3-G, 4-G,</u>
17	<u>5-G, 6-G, 7-G, 9-G, 10-G, 12-G, 13-G, 1-GI, 1-H, 2-H, 3-H, 4-H, 5-H, 6-H, 7-H</u>
18	<u>8-H, 9-H, 1-K, 2-K, 3-K, 4-K, 5-K, 6-KA, 6-KB, 7-KA, 7-KB, 8-K, 9-K, 10-K,</u>
19	<u>11-K, 12-K, 13-KA, 13-KB, 14-K, 15-K, 16-K, 17-K, 18-K, 19-K, 20-K, 21-K</u>
20	<u>22-K, 23-K, 24-K, 25-K, 26-K, 27-K, 28-K, 29-K, 30-K, 31-K, 33-K, 34-K, 35-K</u>
21	1-L, 1-W, 2-W, 3-W, 4-W, 5-W, 6-W, and 7-W of Jefferson Parish; Lafourche
22	Parish; and Precincts 3-20, 4-7, 4-8, 4-9, 4-11, 4-14, 4-15, 4-17, 4-17A, 4-18, 4-20,
23	4-21, 4-22, 4-23, 5-15, 5-16, 5-17, 5-18, 7-41, 7-42, 14-2, 14-3, 14-4, 14-5, 14-6,
24	<u>14-7, 14-8, 14-9, 14-10, 14-11, 14-12, 14-13A, 14-14, 14-15, 14-16, 14-17, 14-18A,</u>
25	<u>14-19, 14-20, 14-21, 16-1, 16-1A, 16-2, 16-3, 16-4, 16-5, 16-6, 16-7, 16-8, 17-1,</u>
26	17-17, 17-18, 17-18A, 17-19, and 17-20 of Orleans Parish.
27	(7) District 7 is composed of Assumption Parish; Precincts 171, 172, 173,
28	<u>174, 175, 176, 177, 178, 179A, 179B, 180, 181, 182, 185B, 187, 195, 196, 200, 201,</u>
29	205, 210, 211, 212, 213A, 213B, 213C, 214A, 214B, 215, 216A, 217, 8-G, and 11-G

Page 3 of 7

1	of Jefferson Parish; Precincts 1-1, 1-2, 1-5, 1-6, 2-1, 2-2, 2-4, 2-6, 2-7, 3-1, 3-8, 3-9,
2	3-12, 3-14, 3-15, 3-18, 3-19, 4-2, 4-3, 4-6, 5-1, 5-2, 5-3, 5-5, 5-7, 5-8, 5-9, 5-10,
3	5-11, 5-12, 5-13, 6-1, 6-2, 6-4, 6-6, 6-7, 6-8, 6-9, 7-1, 7-2, 7-4, 7-5, 7-6, 7-7, 7-8,
4	<u>7-9A, 7-10, 7-11, 7-12, 7-13, 7-14, 7-15, 7-16, 7-17, 7-18, 7-19, 7-20, 7-21, 7-23,</u>
5	<u>7-24, 7-25, 7-25A, 7-26, 7-27, 7-27B, 7-28, 7-28A, 7-29, 7-30, 7-32, 7-33, 7-35,</u>
6	<u>7-37, 7-37A, 7-40, 8-1, 8-2, 8-4, 8-6, 8-7, 8-8, 8-9, 8-12, 8-13, 8-14, 8-15, 8-19,</u>
7	8-20, 8-21, 8-22, 8-23, 8-24, 8-25, 8-26, 8-27, 8-28, 8-30, 9-1, 9-3, 9-4, 9-5, 9-6, 9-7,
8	9-8, 9-9, 9-10, 9-11, 9-12, 9-13, 9-14, 9-15, 9-16, 9-17, 9-19, 9-21, 9-23, 9-25, 9-26,
9	<u>9-28, 9-28C, 9-29, 9-30, 9-30A, 9-31, 9-31A, 9-31B, 9-31D, 9-32, 9-33, 9-34A,</u>
10	<u>9-35, 9-35A, 9-36, 9-36B, 9-37, 9-38, 9-38A, 9-39, 9-39B, 9-40, 9-40A, 9-40C, 9-41,</u>
11	<u>9-41A, 9-41B, 9-41C, 9-41D, 9-42, 9-42C, 9-43A, 9-43B, 9-43C, 9-43E, 9-43F,</u>
12	<u>9-43G, 9-43H, 9-43I, 9-43J, 9-43K, 9-43L, 9-43M, 9-43N, 9-44, 9-44A, 9-44B,</u>
13	<u>9-44D, 9-44E, 9-44F, 9-44G, 9-44I, 9-44J, 9-44L, 9-44M, 9-44N, 9-44O, 9-44P,</u>
14	9-44Q, 9-45, 9-45A, 10-3, 10-6, 10-7, 10-8, 10-9, 10-11, 10-12, 10-13, 10-14, 11-2,
15	11-3, 11-4, 11-5, 11-8, 11-9, 11-10, 11-11, 11-12, 11-13, 11-14, 11-17, 12-1, 12-2,
16	12-3, 12-4, 12-5, 12-6, 12-7, 12-9, 12-10, 12-11, 12-12, 12-13, 12-14, 12-16, 12-17,
17	12-19, 13-1, 13-2, 13-3, 13-4, 13-5, 13-6, 13-7, 13-8, 13-9, 13-10, 13-11, 13-12,
18	<u>13-13, 13-14, 13-15, 13-16, 14-1, 14-23, 14-24A, 14-25, 14-26, 15-1, 15-2, 15-3,</u>
19	<u>15-5, 15-6, 15-8, 15-9, 15-10, 15-11, 15-12, 15-12A, 15-13, 15-13A, 15-13B, 15-14</u> ,
20	15-14A, 15-14B, 15-14C, 15-14D, 15-14E, 15-14F, 15-14G, 15-15, 15-15A, 15-15B,
21	<u>15-16, 15-17, 15-17A, 15-17B, 15-18, 15-18A, 15-18B, 15-18C, 15-18D, 15-18E,</u>
22	<u>15-18F, 15-19, 15-19A, 15-19B, 15-19C, 16-9, 17-2, 17-3, 17-4, 17-5, 17-6, 17-7,</u>
23	17-8, 17-9, 17-10, 17-11, 17-12, 17-13, 17-13A, 17-14, 17-15, and 17-16 of Orleans
24	Parish; St. Charles Parish; St. James Parish; and St. John the Baptist Parish.
25	(8) District 8 is composed of Iberia Parish; Lafayette Parish; St. Martin
26	Parish; St. Mary Parish; and Terrebonne Parish.
27	(9) District 9 is composed of Bossier Parish; Caddo Parish; De Soto Parish;
28	Sabine Parish; Vernon Parish; and Webster Parish.

1	<u>§101.3.</u> Assignment of districts; vacancies, elections; redistricting
2	A. Each justice of the supreme court in office on the effective date of this
3	Section shall be assigned to the district composed as provided by R.S. 13:101.2
4	having the same designation as the district from which the justice was elected and
5	may complete the term for which he was elected.
6	B. The successor to the office of justice of the supreme court shall be elected
7	from the district assigned to that office as provided by Subsection A of this Section.
8	The election shall be from the district composed as provided by R.S. 13:101.2.
9	Section 2. R.S. 13:101, 101.1, and 312.4 are hereby repealed.
10	Section 3.(A) The precincts referenced in this Act are those contained in the file
11	named "2024 Precinct Shapefiles (01-10-2024)" available on the Legislature of Louisiana's
12	website on the effective date of this Section. The 2024 Precinct Shapefiles are based upon
13	those Voting Districts (VTDs) contained in the 2020 Census Redistricting TIGER/Line
14	Shapefiles for the State of Louisiana as those files have been modified and validated through
15	the data verification program of the Louisiana House of Representatives and the Louisiana
16	Senate to represent precinct changes submitted through January 10, 2024, to the Legislature
17	of Louisiana by parish governing authorities pursuant to the provisions of R.S. 18:532 and
18	532.1.
19	(B) When a precinct referenced in this Act has been subdivided by action of the
20	parish governing authority on a nongeographic basis or subdivided by action of the parish
21	governing authority on a geographic basis in accordance with the provisions of R.S.
22	18:532.1, the enumeration in this Act of the general precinct designation shall include all
23	nongeographic and all geographic subdivisions thereof, however such subdivisions may be
24	designated.
25	Section 4.(A) The initial terms of office of supreme court justices to be elected from
26	Districts 8 and 9 as provided for in Section 1 of this Act shall begin on January 1, 2025.
27	(B) The initial term of office of the justice elected from District 8 shall end on
28	January 1, 2032, and the initial term of office of the justice elected from District 9 shall end
29	on January 1, 2030.

### Page 5 of 7

CODING: Words in struck through type are deletions from existing law; words <u>underscored</u> are additions.

- 1
  - Section 5. This Act shall take effect and become operative if and when the proposed
- 2 amendment of Article V of the Constitution of Louisiana contained in the Act which
- 3 originated as House Bill No. \_\_\_\_ of this 2024 First Extraordinary Session of the Legislature
- 4 is adopted at a statewide election and becomes effective.

### DIGEST

The digest printed below was prepared by House Legislative Services. It constitutes no part of the legislative instrument. The keyword, one-liner, abstract, and digest do not constitute part of the law or proof or indicia of legislative intent. [R.S. 1:13(B) and 24:177(E)]

HB 7 Original	2024 First Extraordinary Session	Melerine
IID / Oliginal	2024 I list Extraordinary Session	Wielerine

Abstract: Provides for the redistricting of the state's supreme court and provides for the composition of nine supreme court districts. Effective if and when the proposed amendment of Article V of the Constitution of Louisiana contained in the Act which originated as House Bill No. \_\_\_\_\_ of this 2024 1st E.S. is adopted at a statewide election and becomes effective.

Statistical summaries of <u>proposed law</u> including maps illustrating proposed district boundaries accompany this digest. *(Attached to the bill version on the internet.)* 

<u>Present constitution</u> (Const. Art. V, §3) provides the supreme court must be composed of a chief justice and six associate justices.

<u>Proposed constitution</u> (House Bill No. \_) provides the supreme court must be composed of a chief justice and eight associate justices.

<u>Present constitution</u> (Const. Art. V, §4) provides the state must be divided into at least six supreme court districts, and at least one judge shall be elected from each. Further provides the districts and the number of judges assigned to each on the effective date of this constitution are retained, subject to change by law enacted by two-thirds of the elected members of each house of the legislature.

Proposed constitution (House Bill No. \_\_) retains present constitution.

Proposed law redraws district boundaries for nine supreme court districts.

<u>Proposed law</u> provides the proposed districts are effective for all purposes if and when the <u>proposed constitution</u> is adopted at a statewide election and becomes effective.

<u>Proposed law</u> repeals <u>present law</u> that provides for an additional judgeship for the Court of Appeals for the Fourth Circuit who is assigned to the La. Supreme Court.

<u>Proposed law</u> specifies that precincts referenced in district descriptions are those precincts contained in the file named "2024 Precinct Shapefiles (01-10-2024)" available on the La. legislature's website. The 2024 Precinct Shapefiles are based upon those Voting Districts (VTDs) contained in the 2020 Census Redistricting TIGER/Line Shapefiles for the State of La. as those files have been modified and validated through the data verification program of the La. House of Representatives and the La. Senate to represent precinct changes submitted through Jan. 10, 2024, to the Legislature of La. by parish governing authorities.

Also specifies that if any such precinct has been subdivided by action of the parish governing authority on a nongeographic basis or subdivided by action of the parish

#### Page 6 of 7

CODING: Words in struck through type are deletions from existing law; words <u>underscored</u> are additions.

governing authority on a geographic basis in accordance with <u>present law</u>, the enumeration of the general precinct designation shall include all nongeographic and all geographic subdivisions thereof. Further provides that the territorial limits of the districts as enacted shall continue in effect until changed by law regardless of any subsequent change made to the precincts by the parish governing authority.

<u>Proposed law</u> provides that the initial terms of office of supreme court justices to be elected from Districts 8 and 9 shall begin on Jan. 1, 2025.

<u>Proposed law</u> provides that the initial term of office of the justice elected from District 8 shall end on Jan. 1, 2032, and the initial term of office of the justice elected from District 9 shall end on Jan. 1, 2030.

Effective if and when the proposed amendment of Article V of the Constitution of Louisiana contained in the Act which originated as House Bill No. \_\_\_\_\_ of this 2024 1st E.S. is adopted at a statewide election and becomes effective.

(Adds R.S. 13:101.2 and 101.3; Repeals R.S. 13:101, 101.1, and 312.4)

## Plan Statistics

### Plan: HLS 24 1ES-21 (Melerine)

Districts:	# of Members	Actual Popul	ation	Ideal Population	Absolute Deviation	Relative Deviation
District 1	1	510	,469	517,528	-7,059	-1.364%
District 2	1	495	,390	517,528	-22,138	-4.278%
District 3	1	543	,776	517,528	26,248	5.072%
District 4	1	491	,311	517,528	-26,217	-5.066%
District 5	1	534	,506	517,528	16,978	3.281%
District 6	1	536	,376	517,528	18,848	3.642%
District 7	1	522	,216	517,528	4,688	0.906%
District 8	1	522	,435	517,528	4,907	0.948%
District 9	1	501	,278	517,528	-16,250	-3.140%
Grand Total:	9	4,657,	757	4,657,752		
Ideal Population F Number of Districts		517528 9			Ideal - A Remai	
Range of District P	opulations:	491,311	to	543,776	Unassigned Popula	
Absolute Mean Dev	viation:	5,829				
Absolute Range:		-26,217	to	26,248		
Absolute Overall	Range:	52,465				
Relative Mean Dev	viation:	3.08%				
Relative Range:		-5.07%	to	5.07%		
Relative Overall R	Range:	10.14%				

# **Total Population**

Plan: HLS 24 1ES-21 (Melerine)

	Total Population	Total White	Total Black	Total Asian	Total American Indian	Total Other	Total Hispanic	VAP Total	VAP White	VAP Black	VAP Asian	VAP American Indian	VAP Other	VAP Hispanic Total	
District 1	510,469	346,704	111,693	10,162	10,494	31,416	37,742	387,779	273,417	77,511	7,236	7,737	21,878	25,456	
	100.000%	67.919%	21.880%	1.991%	2.056%	6.154%	7.394%	100.000%	70.508%	19.988%	1.866%	1.995%	5.642%	6.565%	
District 2	495,390	164,503	298,656	8,435	4,655	19,141	23,038	378,710	136,700	217,861	6,625	3,577	13,947	16,599	
	100.000%	33.207%	60.287%	1.703%	0.940%	3.864%	4.650%	100.000%	36.096%	57.527%	1.749%	0.945%	3.683%	4.383%	
District 3	543,776	369,848	139,232	7,988	8,194	18,514	22,930	408,736	286,168	97,903	5,694	5,951	13,020	15,779	
	100.000%	68.015%	25.605%	1.469%	1.507%	3.405%	4.217%	100.000%	70.013%	23.953%	1.393%	1.456%	3.185%	3.860%	
District 4	491,311	322,821	135,081	6,694	10,089	16,626	19,724	380,660	256,979	98,450	5,013	7,725	12,493	14,487	
	100.000%	65.706%	27.494%	1.362%	2.053%	3.384%	4.015%	100.000%	67.509%	25.863%	1.317%	2.029%	3.282%	3.806%	
District 5	534,506	368,185	111,580	14,569	8,609	31,563	36,286	408,132	289,950	79,322	10,657	6,428	21,775	24,450	
	100.000%	68.883%	20.875%	2.726%	1.611%	5.905%	6.789%	100.000%	71.043%	19.435%	2.611%	1.575%	5.335%	5.991%	
District 6	536,376	323,225	113,119	22,318	11,882	65,832	84,132	421,632	266,408	82,507	17,137	8,601	46,979	59,789	
	100.000%	60.261%	21.089%	4.161%	2.215%	12.273%	15.685%	100.000%	63.185%	19.568%	4.064%	2.040%	11.142%	14.180%	
District 7	522,216	167,004	303,028	15,983	5,424	30,777	40,303	408,002	141,621	227,144	12,753	4,237	22,247	28,409	
	100.000%	31.980%	58.027%	3.061%	1.039%	5.894%	7.718%	100.000%	34.711%	55.672%	3.126%	1.038%	5.453%	6.963%	
District 8	522,435	322,711	144,751	11,752	14,850	28,371	33,441	396,096	256,406	101,595	8,465	10,304	19,326	22,285	
	100.000%	61.771%	27.707%	2.249%	2.842%	5.431%	6.401%	100.000%	64.733%	25.649%	2.137%	2.601%	4.879%	5.626%	
District 9	501,278	272,651	185,979	9,387	12,863	20,398	24,953	380,801	216,862	133,476	6,836	9,680	13,947	16,408	
	100.000%	54.391%	37.101%	1.873%	2.566%	4.069%	4.978%	100.000%	56.949%	35.051%	1.795%	2.542%	3.663%	4.309%	
rand Total	4,657,757 100.000%	2,657,652 57.059%	1,543,119 33.130%	107,288 2.303%	87,060 1.869%	262,638 5.639%	322,549 6.925%	3,570,548 100.000%	2,124,511 59.501%	1,115,769 31.249%	80,416 2.252%	64,240 1.799%	185,612 5.198%	223,662 6.264%	

## Voter Registration

### Plan: HLS 24 1ES-21 (Melerine)

					Reg Dem	Reg Rep	Reg Other	
	Reg Total	Reg White	Reg Black	Reg Other	Total	Total	Total	
	Dec 2023	Dec 2023	Dec 2023	 				
District 1	303,572	233,077	52,360	18,135	83,364	130,598	89,610	
	78.285%	76.778%	17.248%	5.974%	27.461%	43.020%	29.519%	
District 2	287,661	101,943	174,748	10,970	163,820	56,149	67,692	
	75.958%	35.439%	60.748%	3.814%	56.949%	19.519%	23.532%	
District 3	312,253	229,490	71,951	10,812	109,826	120,729	81,698	
	76.395%	73.495%	23.043%	3.463%	35.172%	38.664%	26.164%	
District 4	292,716	212,199	71,159	9,358	91,677	128,261	72,778	
	76.897%	72.493%	24.310%	3.197%	31.319%	43.818%	24.863%	
District 5	328,303	248,702	62,139	17,462	97,274	139,687	91,342	
	80.440%	75.754%	18.927%	5.319%	29.629%	42.548%	27.822%	
District 6	311,887	220,404	55,245	36,238	106,219	109,516	96,152	
	73.971%	70.668%	17.713%	11.619%	34.057%	35.114%	30.829%	
District 7	323,094	112,980	184,074	26,040	199,783	42,027	81,284	
	79.189%	34.968%	56.972%	8.060%	61.834%	13.008%	25.158%	
District 8	310,008	215,552	77,546	16,910	99,713	123,148	87,147	
	78.266%	69.531%	25.014%	5.455%	32.165%	39.724%	28.111%	
District 9	272,793	166,099	92,607	14,087	100,830	101,511	70,452	
	71.637%	60.888%	33.948%	5.164%	36.962%	37.212%	25.826%	
Grand Total	2,742,287	1,740,446	841,829	160,012	1,052,506	951,626	738,155	

pl	it	S
	pl	plit

Plan: H	LS 24 1	ES-21 (	Melerine)
---------	---------	---------	-----------

	Total	Total	Total	Total	Total American	Total					VAP American		Reg Total		Reg Black	Reg Other	
	Population	White	Black	Asian	Indian	Other	VAP Total	VAP White	VAP Black	VAP Asian	Indian	VAP Other	Dec 2023	Dec 2023	Dec 2023	Dec 2023	
District 1																	
Plaguemines	23,515	14,287	5,428	1,317	697	1,786	17,334	10,856	3,857	925	500	1,196	13,143	8,996	2,934	1,213	
St. Bernard	43,764	24,497	12,309	1,381	947	4,630	31,775	18,992	7,944	982	688	3,169	25,685	18,044	5,593	2,048	
St. Tammany	264,570	196,641	38,643	5,774	5,660	17,852	202,228	154,621	26,761	4,075	4,161	12,610	174,307	141,262	21,129	11,916	
Tangipahoa	133,157	81,336	41,879	1,474	2,454	6,014	101,491	65,205	29,217	1,100	1,827	4,142	63,286	46,172	14,812	2,302	
Washington	45,463	29,943	13,434	216	736	1,134	34,951	23,743	9,732	154	561	761	27,151	18,603	7,892	656	
District 1	510,469 100.000%	346,704 67.919%	111,693 21.880%	10,162 1.991%	10,494 2.056%	31,416 6.154%	387,779 100.000%	273,417 70.508%	77,511 19.988%	7,236 1.866%	7,737 1.995%	21,878 5.642%	303,572 78.285%	233,077 76.778%	52,360 17.248%	18,135 5.974%	
District 2																	
Avoyelles	39,693	25,625	11,678	434	767	1,189	30,578	20,269	8,311	379	570	1,049	21,438	15,242	5,622	574	
Concordia	18,687	10,275	7,725	122	233	332	14,217	8,108	5,613	100	167	229	11,419	6,816	4,418	185	
*East Baton Ro		55,020	171,592	6,342	1,833	13,710	189,190	47,107	126,124	4,913	1,460	9,586	138,244	32,859	98,081	7,304	
East Carroll	7,459	2,054	5,272	29	43	61	5,901	1,773	4,043	19	27	39	4,564	1,218	3,305	41	
East Feliciana	19,539	11,516	7,341	91	262	329	16,183	9,740	5,918	61	198	266	13,327	7,805	5,075	447	
Madison	10,017	3,475	6,363	20	59	100	7,435	2,906	4,391	9	48	81	7,068	2,439	4,518	111	
*Ouachita	47,095	6,055	38,754	725	254	1,307	34,424	5,487	26,979	647	186	1,125	26,183	2,495	22,864	824	
Pointe Coupee	20,758	12,395	7,504	107	159	593	16,250	10,108	5,502	91	119	430	14,107	9,040	4,837	230	
*Rapides	33,225	9,149	22,741	331	402	602	24,668	7,330	16,384	244	293	417	18,933	5,563	12,686	684	
Richland	20,043	11,785	7,603	83	258	314	15,383	9,338	5,546	66	203	230	13,141	8,144	4,753	244	
St. Helena	10,920	4,527	6,031	39	134	189	8,463	3,805	4,371	28	109	150	8,260	3,626	4,492	142	
Tensas	4,147	1,744	2,312	23	26	42	3,235	1,446	1,728	12	23	26	3,485	1,510	1,937	38	
West Feliciana	15,310	10,883	3,740	89	225	373	12,783	9,283	2,951	56	174	319	7,492	5,186	2,160	146	
District 2	495,390 100.000%	164,503 33.207%	298,656 60.287%	8,435 1.703%	4,655 0.940%	19,141 3.864%	378,710 100.000%	136,700 36.096%	217,861 57.527%	6,625 1.749%	3,577 0.945%	13,947 3.683%	287,661 75.958%	101,943 35.439%	174,748 60.748%	10,970 3.814%	
District 3																	
Acadia	57,576	44,480	10,864	238	573	1,421	42,943	34,071	7,383	173	400	916	36,151	29,438	5,995	718	
Allen	22,750	16,327	4,490	246	947	740	17,510	12,751	3,275	182	646	656	11,079	8,704	1,920	455	
Beauregard	36,549	29,529	4,649	402	1,052	917	27,489	22,304	3,495	269	773	648	22,071	18,639	2,264	1,168	
Calcasieu	216,785	139,772	59,386	4,702	3,536	9,389	163,166	108,789	41,898	3,359	2,604	6,516	111,819	80,364	26,493	4,962	
Cameron	5,617	5,232	125	30	75	155	4,358	4,100	79	23	47	109	4,072	3,936	61	75	
Evangeline	32,350	21,354	9,235	241	280	1,240	24,408	16,460	6,483	187	217	1,061	20,388	14,274	5,744	370	
Jefferson Davis	32,250	25,066	5,837	183	472	692	24,039	19,121	4,006	111	325	476	18,733	15,509	2,784	440	
St. Landry	82,540	43,611	35,836	499	636	1,958	61,811	34,209	25,497	353	451	1,301	52,429	28,933	22,135	1,361	
Vermilion	57,359	44,477	8,810	1,447	623	2,002	43,012	34,363	5,787	1,037	488	1,337	35,511	29,693	4,555	1,263	
District 3	543,776 100.000%	369,848 68.015%	139,232 25.605%	7,988 1.469%	8,194 1.507%	18,514 3.405%	408,736 100.000%	286,168 70.013%	97,903 23.953%	5,694 1.393%	5,951 1.456%	13,020 3.185%	312,253 76.395%	229,490 73.495%	71,951 23.043%	10,812 3.463%	

District 4

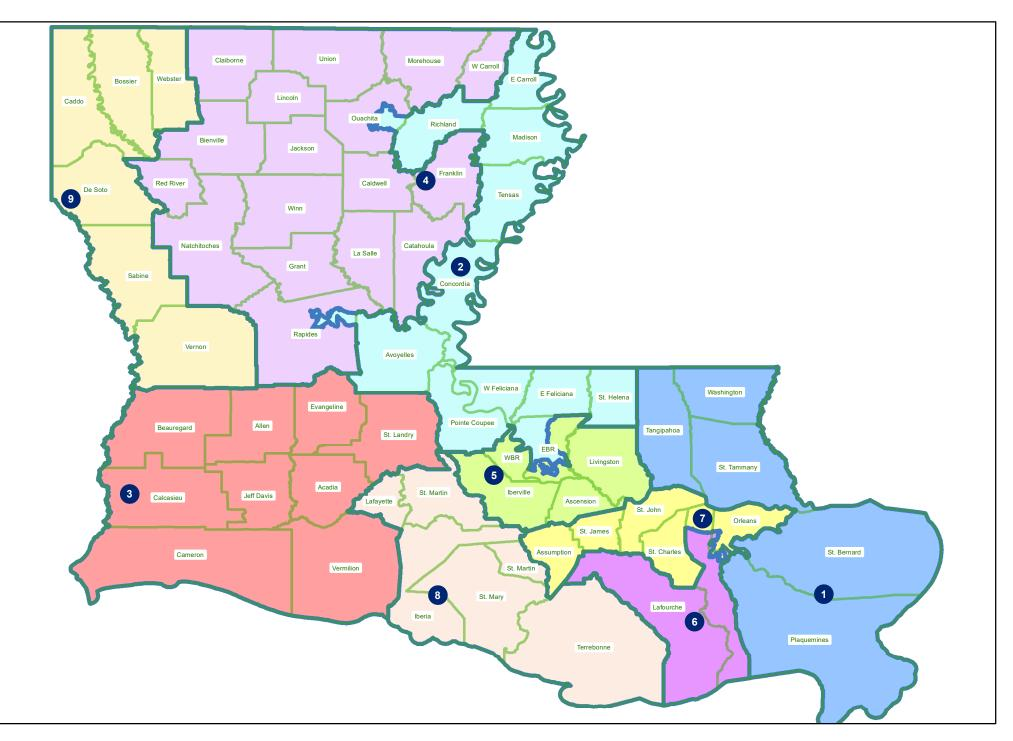
Plan: HLS 24 1ES-21 (Melerine)

	Total Population	Total White	Total Black	Total Asian	Total American Indian	Total Other	VAP Total	VAP White	VAP Black	VAP Asian	VAP American Indian	VAP Other	Reg Total Dec 2023	Reg White Dec 2023	Reg Black Dec 2023	Reg Other Dec 2023	
Bienville	12,981	6,950	5,600	57	207	167	10,073	5,486	4,284	30	162	111	8,336	4,509	3,728	99	
Caldwell	9,645	7,646	1,632	51	150	166	7,478	5,969	1,224	46	116	123	5,813	4,959	762	92	
Catahoula	8,906	5,776	2,395	46	119	570	6,951	4,557	1,736	33	87	538	6,113	4,363	1,695	55	
Claiborne	14,170	7,263	6,360	88	185	274	11,507	6,258	4,824	55	140	230	8,390	4,557	3,677	156	
Franklin	19,774	12,492	6,802	70	205	205	15,028	9,901	4,779	44	153	151	12,350	8,524	3,718	108	
Grant	22,169	17,709	3,335	133	644	348	17,527	13,964	2,717	97	507	242	12,226	10,764	1,120	342	
Jackson	15,031	9,967	4,166	175	255	468	11,783	7,967	3,125	140	174	377	9,375	6,570	2,610	195	
La Salle	14,791	11,348	1,422	283	372	1,366	11,563	8,636	1,065	264	271	1,327	8,380	7,633	583	164	
Lincoln	48,396	26,034	19,364	892	662	1,444	38,655	21,306	15,119	744	526	960	24,408	15,139	8,357	912	
Morehouse	25,629	12,281	12,484	160	370	334	20,062	10,095	9,300	117	279	271	15,440	7,806	7,377	257	
Natchitoches	37,515	19,361	15,725	255	861	1,313	29,349	16,010	11,415	198	683	1,043	20,675	11,761	8,016	898	
*Ouachita	113,273	82,490	22,463	2,063	2,407	3,850	85,776	64,487	15,311	1,471	1,873	2,634	69,447	55,654	11,157	2,636	
*Rapides	96,798	68,361	19,851	2,097	2,700	3,789	74,124	54,043	13,821	1,542	2,041	2,677	56,353	44,393	9,273	2,687	
Red River	7,620	4,195	3,106	25	171	123	5,714	3,338	2,164	3	116	93	5,475	3,034	2,358	83	
Union	21,107	14,460	5,224	62	338	1,023	16,632	11,807	3,861	39	254	671	14,802	10,847	3,497	458	
West Carroll	9,751	7,894	1,425	27	180	225	7,532	6,223	1,010	20	136	143	6,871	5,770	1,013	88	
Winn	13,755	8,594	3,727	210	263	961	10,906	6,932	2,695	170	207	902	8,262	5,916	2,218	128	
vistrict 4	491,311 100.000%	322,821 65.706%	135,081 27.494%	6,694 1.362%	10,089 2.053%	16,626 3.384%	380,660 100.000%	256,979 67.509%	98,450 25.863%	5,013 1.317%	7,725 2.029%	12,493 3.282%	292,716 76.897%	212,199 72.493%	71,159 24.310%	9,358 3.197%	
istrict 5																	
Ascension	126,500	81,141	32,216	2,300	2,004	8,839	91,957	61,136	22,139	1,514	1,390	5,778	78,646	55,542	18,828	4,276	
*East Baton Ro		141,049	41,806	10,083	2,894	12,452	166,422	116,774	30,666	7,686	2,287	9,009	130,593	99,886	21,421	9,286	
Iberville	30,241	14,833	13,730	202	274	1,202	24,086	12,462	10,232	149	221	1,022	19,906	9,999	9,484	423	
Livingston	142,282	116,855	12,658	1,697	3,111	7,961	105,141	88,432	8,136	1,099	2,311	5,163	82,405	73,655	5,642	3,108	
West Baton Ro		14,307	11,170	287	326	1,109	20,526	11,146	8,149	209	219	803	16,753	9,620	6,764	369	
vistrict 5	534,506 100.000%	368,185 68.883%	111,580 20.875%	14,569 2.726%	8,609 1.611%	31,563 5.905%	408,132 100.000%	289,950 71.043%	79,322 19.435%	10,657 2.611%	6,428 1.575%	21,775 5.335%	328,303 80.440%	248,702 75.754%	62,139 18.927%	17,462 5.319%	
istrict 6				/0												2.2.2.70	
*Jefferson	381,654	206,595	92,118	18,916	6,972	57,053	299,677	172,076	67,100	14,541	5,273	40,687	221,466	144,704	46,767	29,995	
Lafourche	97,557	71,710	15,855	1,025	4,224	4,743	74,619	56,838	11,077	738	2,777	3,189	54,238	45,481	6,277	2,480	
*Orleans	57,165	44,920	5,146	2,377	686	4,036	47,336	37,494	4,330	1,858	551	3,103	36,183	30,219	2,201	3,763	
vistrict 6	536,376 100.000%	323,225 60.261%	113,119 21.089%	22,318 4.161%	11,882 2.215%	65,832 12.273%	421,632 100.000%	266,408 63.185%	82,507 19.568%	17,137 4.064%	8,601 2.040%	46,979 11.142%	311,887 73.971%	220,404 70.668%	55,245 17.713%	36,238 11.619%	
District 7															,,,		
		13,722	6,220	96	258	743	16,616	44 445	4,707	57	197	510	13,323	8,977	4,131	215	
Assumption	21,039	13.777	0.770		/58	(4.)	Innin	11,145	4.707		197	510	10.07.0	0.977	4.1.51	/15	

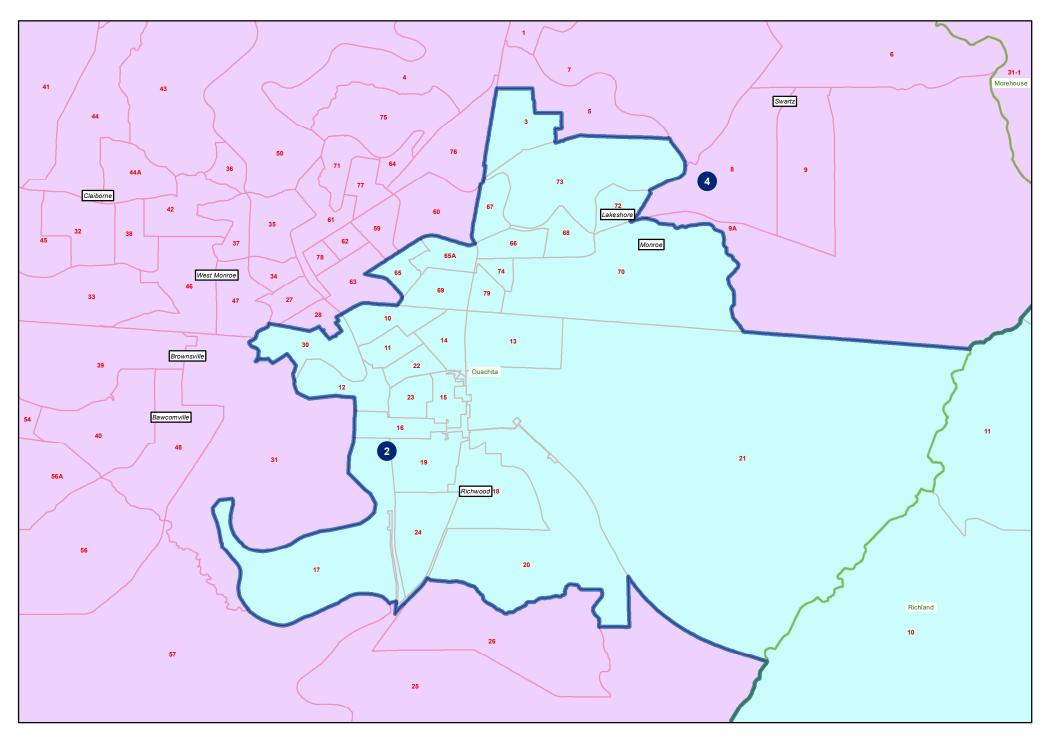
Plan: H	LS 24 1	ES-21 (N	lelerine)
---------	---------	----------	-----------

	Total Population	Total White	Total Black	Total Asian	Total American Indian	Total Other	VAP Total	VAP White	VAP Black	VAP Asian	VAP American Indian	VAP Other	Reg Total Dec 2023	Reg White Dec 2023	Reg Black Dec 2023	Reg Other Dec 2023	
District 7																	
*Orleans	326,832	81,542	213,823	10,479	2,980	18,008	258,860	72,758	161,738	8,662	2,397	13,305	202,207	55,906	128,389	17,912	
St. Charles	52,549	33,550	13,928	837	925	3,309	39,541	26,154	9,890	529	667	2,301	33,582	23,411	8,270	1,901	
St. James	20,192	9,973	9,762	60	82	315	15,505	7,883	7,297	31	64	230	14,531	7,116	7,196	219	
St. John the E	Baptist 42,477	13,877	25,196	403	465	2,536	32,503	11,622	18,437	323	350	1,771	27,484	9,338	16,653	1,493	
District 7	522,216 100.000%	167,004 31.980%	303,028 58.027%	15,983 3.061%	5,424 1.039%	30,777 5.894%	408,002 100.000%	141,621 34.711%	227,144 55.672%	12,753 3.126%	4,237 1.038%	22,247 5.453%	323,094 79.189%	112,980 34.968%	184,074 56.972%	26,040 8.060%	
District 8																	
Iberia	69,929	39,206	24,556	2,123	794	3,250	52,791	31,295	17,069	1,562	581	2,284	42,188	26,848	13,441	1,899	
Lafayette	241,753	153,363	65,136	6,454	3,210	13,590	183,875	121,608	45,917	4,664	2,387	9,299	148,809	105,798	34,745	8,266	
St. Martin	51,767	33,259	15,921	597	539	1,451	39,404	26,278	11,293	407	413	1,013	33,997	23,306	9,880	811	
St. Mary	49,406	26,949	15,991	835	1,670	3,961	37,521	21,594	11,520	593	1,173	2,641	29,204	17,999	9,570	1,635	
Terrebonne	109,580	69,934	23,147	1,743	8,637	6,119	82,505	55,631	15,796	1,239	5,750	4,089	55,810	41,601	9,910	4,299	
District 8	522,435 100.000%	322,711 61.771%	144,751 27.707%	11,752 2.249%	14,850 2.842%	28,371 5.431%	396,096 100.000%	256,406 64.733%	101,595 25.649%	8,465 2.137%	10,304 2.601%	19,326 4.879%	310,008 78.266%	215,552 69.531%	77,546 25.014%	16,910 5.455%	
District 9																	
Bossier	128,746	81,052	32,551	3,492	3,273	8,378	95,876	62,931	22,440	2,448	2,477	5,580	65,726	48,229	13,555	3,942	
Caddo	237,848	103,457	119,304	4,034	3,840	7,213	182,407	85,059	86,359	3,008	2,958	5,023	131,942	64,381	61,471	6,090	
De Soto	26,812	15,284	9,973	117	740	698	20,440	11,909	7,425	86	557	463	17,887	11,005	6,317	565	
Sabine	22,155	15,036	3,861	94	2,723	441	17,064	12,054	2,655	66	1,970	319	13,570	10,287	1,912	1,371	
Vernon	48,750	35,087	7,611	1,442	1,600	3,010	36,261	26,765	5,133	1,074	1,160	2,129	22,409	18,129	2,608	1,672	
Webster	36,967	22,735	12,679	208	687	658	28,753	18,144	9,464	154	558	433	21,259	14,068	6,744	447	
District 9	501,278 100.000%	272,651 54.391%	185,979 37.101%	9,387 1.873%	12,863 2.566%	20,398 4.069%	380,801 100.000%	216,862 56.949%	133,476 35.051%	6,836 1.795%	9,680 2.542%	13,947 3.663%	272,793 71.637%	166,099 60.888%	92,607 33.948%	14,087 5.164%	

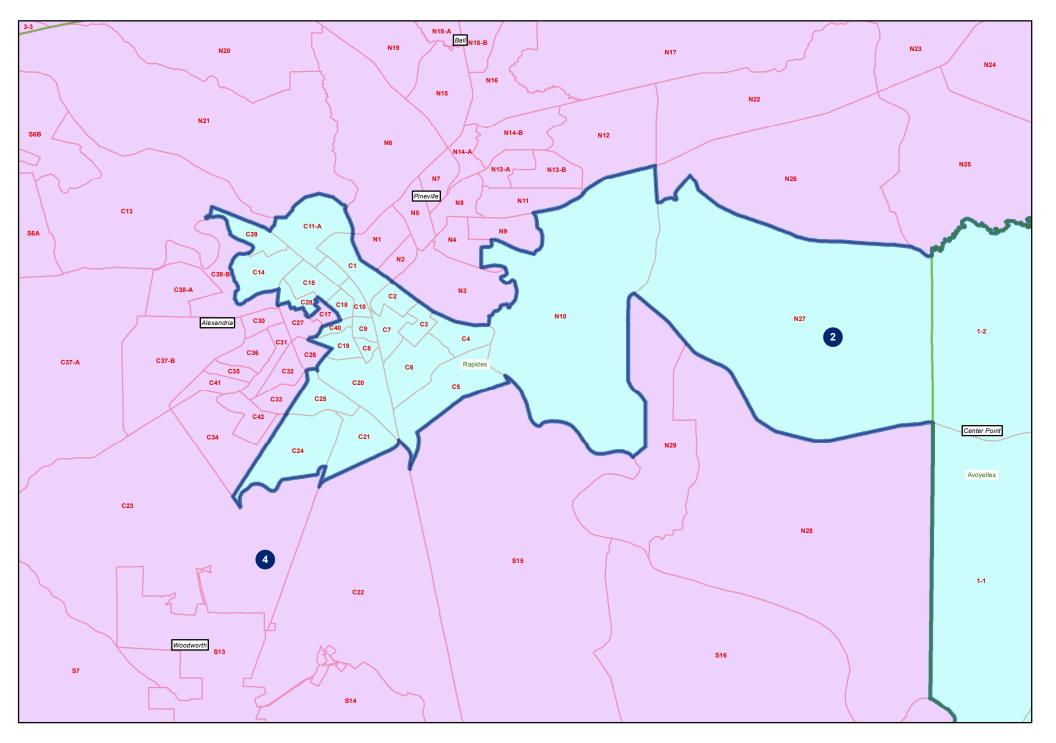
### HLS 24 1ES-21 (Melerine) Statewide



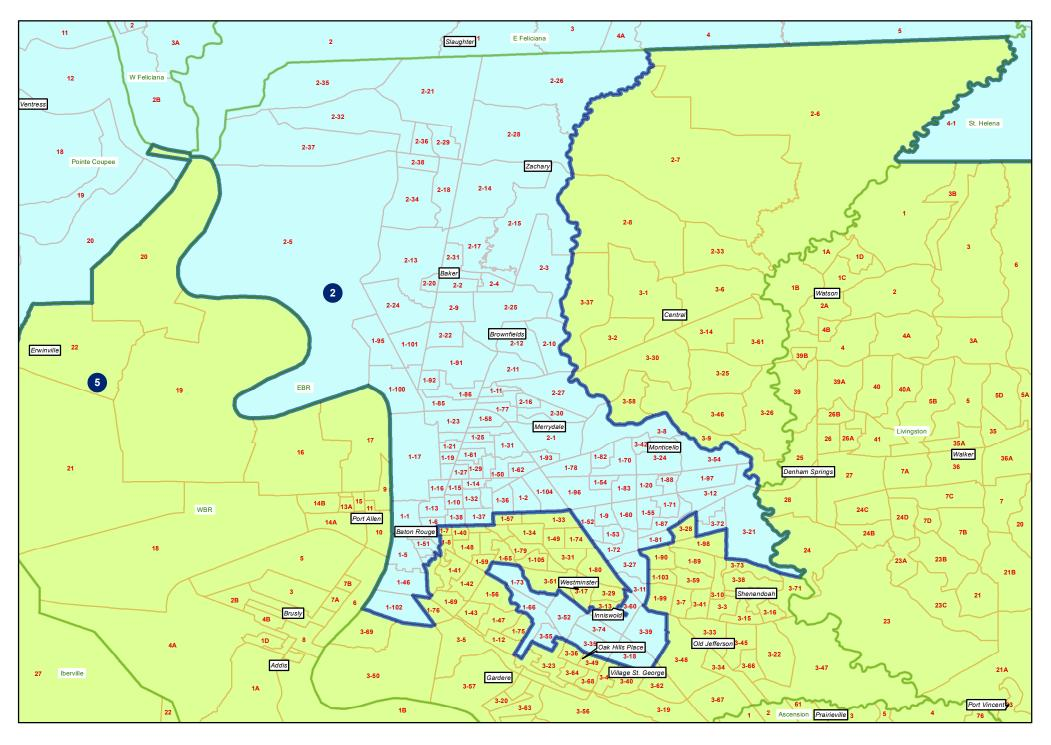
### HLS 24 1ES-21 (Melerine) Ouachita Parish



HLS 24 1ES-21 (Melerine) Rapides Parish



HLS 24 1ES-21 (Melerine) East Baton Rouge Parish



#### HLS 24 1ES-21 (Melerine) Orleans and Jefferson Parishes

